# Artesia Advocate.

#### FRIDAY, JULY 27, 1917.

its.

ate

tiff

vas

fay the of

nd

her

of

Oth

for

the

ith

ex-

aid

ust

ter

Cen

and

of ter

op-

led

ses

idy tie to

the

ast

of

nge

Ind

to

the

inte

to

ap-

tre-

the

by

ing

ale.

ned

1917

the,

the

ate

the

ale

es.

lis-

osts

ally

lest

aid

aid

re.

3th

ter.

M. 1

1 E.

on

En-

V3/4, 14,

. P.

ion

to

de

ike-

ad-

hit

on No.

14; hip

an, ake lish

ed, nis-M.,

#### ARTESIA, NEW MEXICO. 3

### The United States Government Co-operates

with the 7,600 member banks in maintaining the Federal Reserve Banking System for the protection. of the business interests of the country. Through the Federal Reserve Board in Washington it supervises the twelve Federal Reserve Banks; it appoints a part of their directors; and deposits its funds largely with them.

This co-operation greatly increases the value of the system to us and our community.

Are you linked up with this new National system as one of our depositors? If not, you should delay no longer.

FIRST NATIONAL BANK

### Household Goods and Furniture at Private Sale.

I will sell all my Household Goods and Furniture at private sale at my residence in Artesia. Those who wish to secure bargains should call early before the articles have been picked over. The sale is now on and will continue until the goods are all sold.

### J. E. Acord.

### Much Needed Labor Bureau Established.

There is much oil activity in evidence up and down the Valley, this week, from Roswell to Lakewood and a very optimistie feeling prevails in local oil circles.

Oil News

ple are down between 500 and 600 feet in their new well and

At Roswell the Toltec peo-

In order to aid in meeting this shortage a State Labor Bureau has been established and is al-

ready doing good work. The plan of it's work is simple but

It is the duty of every farmer obtain them by submitting in the State to notify his com- school credits. The object of munity man at the earliest pos- the institute then should not siable moment how much help be certification; and we believe he will need and when he will jit should be largly a review of need it. It is likewise the duty methods in common school of those willing to do farm subjects, and in High School work as well as those who are subjects if there is a sufficient now doing that work to notify number interested.

their community men. This Bureau will do the State a. great amount of good if the people it wants to help will help it aid them by giving their entire support and cooperation.

### Lower Cottonwood News.

The Happy Hour Club met with Mrs. W. F. Hollomor. July 18, 1917. A nice crowd of this subject. The same apwas present as quite a number plies to renewals or extentions of Artesia ladies met with us. Comfort kits and bags were worked on for Co. C. At the business meeting Mrs. J. B. Atkeson gave us a very interesting talk on Red Cross work. Thenext meeting will be with Mrs. D. B. Mills. August 1, 1917.

Miss Frances Lathrop will give a canning demonstration at Lower Cottonwood School house July 30, at one o'clock. All the ladies of Upper and Lower Cottonwood and any others interested, are requested to be present. If you

The increase in the acerage of farm crops in New Mexico have anything to can, bring it has caused a shortage of labor and your cans and Miss Lathin many Counties of the State. rop will assist you with the work.

> Mr. Jerome lost two valuable cows at Shaplands pasture last week.

at Albuquerque.

**EXAMINATIONS** Examinations will be offered

at the close of the Institute as usual.

CERTIFICATION

Teachers who desire to know how to obtain a certificate should write the State Super intendent, J. H. Wagner, Santa Fe, N. M. It is a waste of time to write county superintendents of certificates. Teachers must have a first grade certificate or better to teach in Eddy County. The County Board of Education has passed a rule that requires a teacher either to have had experience, or if the teacher is

mal training of a quality and quanity sufficient to satisfy the board. Also, no teacher will district.

may be necessary.

Very truly yours,

Farm Loan Appraiser

Coming.

In a letter from the Secretary

of the Federal Land Bank at

Wichita, Kansas, date of July

21st, to Mr. B. P. Williams,

"Replying to your letter of

July 17th; our Appraisers' De-

partment advises that an ap-

praiser will be in the district

of Artesia within ten to sixteen

days. You may depend upon

this statement es being defin.

Justas soon as his reports

are received your applications

will be given immediate con-

Artesia, the Secretary says:

quired to be read by all first this time Crume was standing grade teachers for the year 1916 on the pump above Ayers. The -17 are: Charters Teaching the gas escaped from the well and Common Branches, and Graves struck Crume in the face. Stedents History of Education, Ayers noticed his condition

inexperienced to have had Nor

from the Charles Ilfield., Co., unable to hold him.

Ayers atttempted to carry him up the ladder but the gas



VOL. 14 NO. 47

### Your Bank if it is doing its full duty. is Your Best Business Friend.

Our most earnest desire is to merit the friendship of every resident of this community, whether our customer or not. It may be our experience has covered your particular situation. For disinterested advice bring your Business Problems to us.



pany were starting to repair elated over his splendid sales be allowed to teach in any dis the pump on well when the ac of Chevrolet cars. Will Taytrict who is related to any cident occurred. The pit around lor and S. A. Kemp are recent member of the board in that the well is twenty feet deep purchasers. Taylor will use and a ladder leads to the botton his car on the plains east of READING CIRCLE WORK Ayers had gone down first and here, and the Kemp car goes The Reading Circle books re had turned on the water. At to the Lakewood country.

E. C. Brown went from Roswell to Carlsbad vesterday to undergo an operation for appendicitis. He was with the Joyce Pruit Company here last These books may be obtained and came to his rescue, but was year and has been employed by the Mabie-Lowry Co. lately

Spot cash paid for old brass

indications are said to be good.

nia people are begining work ist with his office at State Colon the Moots place, N. W. of lege, New Mexico. The plan town. The Company drilling provides for a State organizathis well, are connected with tion, a representative for each the Union Oil Company of County and a local representa-California.

of California have about com- resentatives gather and list the pleted all their lease arrange- data of the needs of the farm. ments etc. and will soon com- ers in their community and mence active drilling.

Artesia, the Home Refinery adjustments adjustments bas-Company, are down over 800 ed upon this information and feet and are setting their first report the deficit or the surplus string of casing, which, it is of labor to the County Agent. expected, will case off the ar- He with the reports from all tesian water from the first oil the communities of his County sand and give a good shallow at hand adjusts the needs of producer.

At the "Altus" well, S. E. of community. They make local

all mowers and rakes. L. P. ialist who adjusts the needs of Evans.

effective. Bureau is The headed by Herman R. Crile, At Lake Arthur the Califor- the State Farm Labor Special-

tive for each community in The Richfield Oil Company every County. The local repalso the available labor in their

his community and reports the

deficit or surplus to the Office Complete line of repairis for of the State Farm Labor Specthe County and the State.

### Motorcycle for Sale

A good Indian Motorcycle for Sale at a bargain. The machine is in good repair, has new tires, and is well equipped. Call and inspect it if interested.

V. L. GATES, Artesia.

We Invite You Come See Our **Display of Pocket Knives** 

> IXL GEO. WESTENHOLM-The kind your Daddy carried.

Carborundum Hones keep them sharp. 15c and up.

PHONE 34

Jøyce-Pruit Hardware Dept.

Mr. Maynard Brown and children went to Artesia last Saturday.

Mr. D. B. Mill's father is fee will be one dollar. visiting the Mills family.

son and family left last week point of information regarding of fresh air, Ayers one more in their car for points in Texas the institute. However this time went down the ladder and to visit relatives.

#### Institute Announcement.

Owing to the scarcity of school funds, we are taking this method to announce the institute for Eddy County for the year 1917.

#### PLACE

The institute will be held in Carlsbad at the High School building.

TIME The Institute will begin Aug-

ust 13th, and will continue two weeks.

#### INSTRUCTORS

The Institute will be conducted by J. H. Vaughan, State College. He will be assisted by F. M. Hatfield, J. B. Taylor, and Mrs. Dorothy White Blue, J. W. Knorr, and Co. Supt. W. A. Poore,

COURSE OF STUDY.

Only the first grade course of We now have five appraisers study will be given. There working in New Mexico and will be a number of method we see no reason why we courses offered for those who cannot complete the appraise" already have certificates. The ments there in a very short object will be to make the In- time.'

ite.

sideration.

stitute of real practical value to

those who desire to teach suc- Killed by Sulphur Gas cessfully. The County Superintendent will give a course in

New Mexico School laws, while F. H. Crume, who lives on J. W. Knorr will give practical the Pichque ranch nine miles course in Agriculture. southeast of this city, came to The course of study is plan- his death yesterday afternoon ned in view of the fact that at 5 o'clock from the effects of very few teachers in Eddy gas fumes escaping from the

County desire to attend insti well.

tute to prepare to take examin Crume, in company with ations. Ninety per cent of John Ayers and Carrol Gary, of them have certificates or can the Roswell Hardware Com-

FEES The institute fee will be two dollars, and the examination

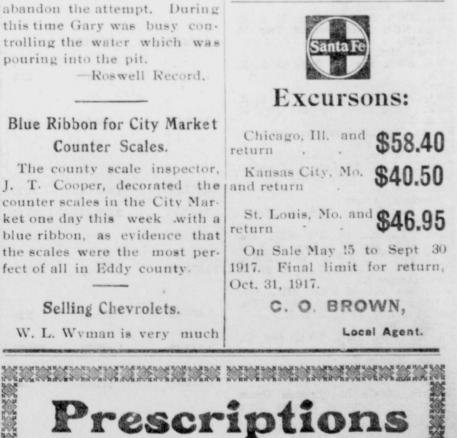
It is believed that this circu- gas had killed him before this Mr. and Mrs. E. C. Hender- lar covers all the essential time. After getting a breath office will gladly supply any attempted to rescue the man, additional information that but again the gas was too W. A. Poore, Eddy County Superintendent trolling the water which was of Schools.

go, Crume fell into the water but it is now believed that the strong and he was forced to abandon the attempt. During this time Gary was busy con-

was having its effect on him copper, iron, rubber boots, shoes and auto tires. L. P. and he was forced to let him Evans.

### Wanted.

Poultry and eggs wanted for which I will pay highest market price. Get my prices before selling. Joe Goodale. Artesia



OUR ACCURACY and promptness in filling prescriptions have won us a decidedly favorable reputation in this community. You can send us the doctors orders and rest content on getting the very best service.

Sickroom specialties of every needed sort can be ordered over the telephone, and we will deliver them without delay. Medical rubber goods of large variety at your disposal. Try one of our hot water bags.

You Can Safely Deal With Us.



### in a Well Pit.

HE DISTRICT COURT, FIFTH NEW MEXICO, COU No. 3	UNTY OF CI		ATE OF	benefit of Agricultural College). W <sup>1</sup> / <sub>2</sub> NE <sup>1</sup> / <sub>4</sub> , W <sup>1</sup> / <sub>2</sub> SE <sup>1</sup> / <sub>4</sub> and E <sup>1</sup> / <sub>2</sub> SW <sup>1</sup> / <sub>4</sub> Sec. 29, Twp. 15 S., R. 26 E. Sutter J. H	13,886.10	4,628.71		J. (¼); Williamson, M. O. (1-6) and Brown, Charles S. (1-12). SW¼ SE¼ and S½ SW¼ Sec. 8, Two 16 S R 26 E	4,680.00	1,560.01	4.50
THE MATTER OF THE LAKE AN CE OF HEARING ON REPOR'	RTHUR DR. F OF COMM	MISSIONERS U	PON AS-	Sutter, J. H. NW <sup>1</sup> / <sub>4</sub> SE <sup>1</sup> / <sub>4</sub> Sec. 30, Twp 15 S., R. 26 and a part of the E <sup>1</sup> / <sub>2</sub> SE <sup>1</sup> / <sub>4</sub> of said Sec. 30 described as follows: Begin-				Twp. 16 S., R. 26 E. Southworth, Ella W. SW 4 SE 4 Sec. 4, Twp. 16 S., R. 26 E.; E 4, E 1/2 SW 4 and SE 4 SW 4 SE 52 E 1/2 SW 4 and SE 4	4,080.00	1,500.01	4.50
ION. otice is hereby given that on the office of the clerk of the above n	16th day of nentioned co	July, 1917, there urt and in the a	e was filed bove men-	the south line of the SE <sup>1</sup> / <sub>4</sub> of said section, thence due north 1799.7 feet,			•	NW <sup>1</sup> / <sub>4</sub> Sec. 9, Twp. 16 S., R. 26 E. W <sup>1</sup> / <sub>2</sub> W <sup>1</sup> / <sub>2</sub> , and SE <sup>1</sup> / <sub>4</sub> SW <sup>1</sup> / <sub>4</sub> Sec. 10, Twp. 16 S., R. 26 E.; also NW <sup>1</sup> / <sub>4</sub> Sec. 15, Twp. 16 S., R. 26 E.	37,416.87	12,472.27	564.10
ges and cost of construction aga	inst the lan	assessments for ds lying within	the Lake	the right of way of the P. V. & N. E. Ry., thence southwest along the west				Sparschuh, Ida. NW <sup>1</sup> / <sub>4</sub> NW <sup>1</sup> / <sub>4</sub> and N <sup>1</sup> / <sub>2</sub> SW <sup>1</sup> / <sub>4</sub> NW <sup>1</sup> / <sub>4</sub>			
istrict, and that there was also fil	led at the sa	me time the rep profiles, genera	ort of the 1 map and	line of said right of way to the south line of said section, thence west to the point of beginning.	1,836.47	612.15	13.75	Sec. 26, Twp. 16 S., R. 26 E. Sperry, L. R. and Lukins, Fred J. E <sup>1</sup> / <sub>2</sub> NE <sup>1</sup> / <sub>4</sub> Sec. 29 Twp. 16 S., R. 26 E	690.00 3,858.13	230.00 1,286.04	24.65 22.80
f topography of the proposed wo	rk in said di ages allowed	istrict, and that to the various	there was owners of	Lot No. 1 in Sec. 30, Twp. 15 S., R.	2,165.00	721.67	2.00	State of New Mexico. All of Sec. 16, Twp. 16 S., R. 26 E. State National Bank of Artesia, New	17,453.17	5,817.72	6.30
d statement of the amount asses	s well as a	each lot, tract or detailed stateme	ent of the	Weaver, A. S <sup>1</sup> / <sub>4</sub> S <sup>1</sup> / <sub>2</sub> SE <sup>1</sup> / <sub>4</sub> and S <sup>1</sup> / <sub>4</sub> SE <sup>1</sup> / <sub>4</sub> SW <sup>1</sup> / <sub>4</sub> Sec. 19 and N <sup>3</sup> / <sub>4</sub> N <sup>1</sup> / <sub>2</sub> NE <sup>1</sup> / <sub>4</sub> and N <sup>3</sup> / <sub>4</sub>			``	Mexico. NW <sup>1</sup> / <sub>4</sub> Sec. 17, Twp. 16 S., R. 26 E.	8,495.00	2,831.68	38.30
st of construction, including an a ent of damages and all prelimina	amount neces ry expenses,	ssary to be raise which are set f	ed for the forth upon	NE 4 NW 4 Sec. 30, Twp. 15 S., R. 26.	7,657.10	2,552.35	30.90	Stephenson, R. J. and Reed, F. C. NE¼ SW¼ Sec. 3, Twp. 16 S., R. 26 E.	1,896.88	632.29	
ment sheets numbered from 1 to ere was entered in said cause a for a hearing on said report on	n order of the the 31st da	he court on said av of August, 19	day pro-	Will, O. A. SW14 SW14, N34 SE14 SW14 and				Strand, Ole O. Lots 5, 6 and 7, Sec. 3, Twp. 16 S., R. 26 E. and Lot 8, Sec. 4, Twp. 16 S.,			
at which time and place all pers	sons intereste of the said re	ew Mexico, at t ed herein may a eport.	ppear and	R. 26. Wolf, J. B., and Loleeta Wolf.	7,655.00	2,551.69	29.60	R. 26 E. Tanner, Ellen SW ¼ SW ¼ Sec. 4, Twp. 16 S., R. 26	8,726.97	2,908.99	8.20
description of the lands benefite at of damages awarded to the se damages were allowed and the s	veral tracts,	parcels and eas	ements to		1,010.00	336.67		and NE <sup>1</sup> / <sub>4</sub> NE <sup>1</sup> / <sub>4</sub> Sec. 8, Twp. 16 S., R. 26 E. and N <sup>1</sup> / <sub>2</sub> NW <sup>1</sup> / <sub>4</sub> Sec. 9, Twp. 16 S., R. 26 E.	5,731.25	1,910.41	4.70
or cost of construction of the pr easements and lots of lands in s d by the commissioners of said dis	oposed work aid drainage	against the sa district, as mad	id several de and es-	EDDY CO Adams, Roscoe T.	JUNIT.			Taylor, A. L. W <sup>1</sup> / <sub>2</sub> SW <sup>1</sup> / <sub>4</sub> Sec. 2, Twp. 16 S., R. 26 E., SE <sup>1</sup> / <sub>4</sub> Sec. 3, Twp. 16 S., R. 26 E.;			
ts thereto are as follows, to-wit: CHAVES				Lots 9, 10, 15 and 16, Sec. 4, Twp. 16 S., R. 26 E. Allen County Investment Company,	8,878.18	2,959.39	126.35	L., SE 4 Sec. 3, 1wp. 16 S., R. 20 L., also E <sup>1</sup> / <sub>2</sub> E <sup>1</sup> / <sub>2</sub> Sec. 10, Twp. 16 S., R. 26 E.	16,047.24	5,349.10	25.40
on, Virginia Louise	Benefits	Assessments	Damages	of Iola, Kansas. SE <sup>1</sup> / <sub>4</sub> Sec. 5, Twp. 16 S., R. 26 E. Anderson, Christian H.	3,380.00	1,126.68		Thomas, Floyd Lot 15, Sec. 5, Twp. 16 S., R. 26 E.	287.42	. 95.80	35.00
NW¼ Sec. 32, Tp. 15 S., E. son, Catherine Cane	\$ 2,660.00	\$ 886.66	\$	E ½ NW ¼ Sec. 10, Twp. 16 S., R. 26 E. Beckham, J. P.	4,330.00	1,443.32		Voohees, John N. S <sup>1</sup> / <sub>2</sub> NW <sup>1</sup> / <sub>4</sub> Sec. 20, Twp. 16 S., R. 26 E.	4,825.00	1,608.34	27.20
NW ¼ Sec. 32, Tp. 15 S., R. d, Lula Baker	2,660.00	886.66		Lots 3, 4 and 5 west of Pecos river in Sec. 2, Twp. 16 S., R. 26 E. and Lots 1, 8, 9, 10, 15 and 16 in Sec. 3, Twp.				Wagner, Leva Isbell Pritchard SE <sup>1</sup> / <sub>4</sub> Sec. 15, Twp. 16 S., R. 26 E.	8,637.63	2,879.20	- 99.25
NW 14 and W 12 SW 14 Sec. 30, S., R. 26 E. , James P.	5,367.38	1,789.13	80.55	16 S., R. 26 E. Bigham, B. B. and Ochiltree, Eva B.	13,252.25	4,417.43	13.90	Washington, Mary E. Lots 4, 5, 6 and 7 Sec. 4, Twp. 16 S., R. 26 E.	70.45	23.49	.60
NE¼ NW¼, S¼ N½ NE¼, NW¼, S½ NE¼, part of SE¼				NE <sup>1</sup> / <sub>4</sub> NW <sup>1</sup> / <sub>4</sub> west of Pecos river Sec. 26, Twp. 16 S., R. 26 and N <sup>1</sup> / <sub>2</sub> SE <sup>1</sup> / <sub>4</sub> NW <sup>1</sup> / <sub>4</sub> Sec. 26, Twp. 16 S., R. 26 E.	432.50	144.17		Widaman, Theodore Lots 11, 12, 13 and 14, Sec. 3, Twp. 16 S., R. 26 E.	10,805.00	3,601.67	41.15
ed as follows: Beginning at a 799.7 feet due north of quarter tone midway or south line of				Bogenschutz, Alvin W. NW <sup>1</sup> 4 SE <sup>1</sup> 4, NW <sup>1</sup> 4 SW <sup>1</sup> 4 and E <sup>1</sup> / <sub>2</sub> SW <sup>1</sup> 4 Sec. 4, Twp. 16 S., R. 26 E.,				ASSESSMENT FOR		EFITS	
of said section, thence due 392 feet to a point midway of rth line of the SE¼ of said				and N <sup>1</sup> / <sub>2</sub> NE <sup>1</sup> / <sub>4</sub> Sec. 19, Twp. 16 S., R. 26 E. Brown, Maner S.	7,371.55	2,457.19	6.70	NAME .	BENEFITS	ASSESSMENT OST OF CONSTRU	
, thence due east along sala section line to west line of of way of P. V. & N. E. Ry.,				Lots 12, 13 and 14 Sec. 4, Twp. 16 S., R. 26 E. and Lot 16 Sec. 5 Twp. 16 S., R. 26.	5,643.07	1 991 09		<ul><li>(a) The Atchison, Topeka &amp; Santa</li><li>Fe Ry. Co</li><li>(b) County of Chaves. (For public</li></ul>	13,500.00	4,500.00	
southwest along said right of a point due east of the point				Brummerstedt, J. L. Lots 12 and 13 west of Pecos river in		1,881.03	04.00	highways.) (c) County of Eddy. (For public highways.)	2,160.00 2,160.00	720.00 720.00	-
nning, thence west to point of ng, all in Sec. 30, Tp. 15 S.,	7,667.25	2,555.76	34.10	Sec. 2, Twp. 16 S., R. 26 E. Busby, Sarah L. SW 4 Sec. 20, Twp. 16 S., R. 26 E.	697.00 7,505.00	232.33 2,501.66	.50	It appears from the said report described in the original petition will	that certain ad	ditional lands	
Susan E. SE ¼ Sec. 23, Tp. 15 S. R. 25E. Frank H.	515.00	171.67		Carlesso, Jno. and C. SE <sup>1</sup> / <sub>4</sub> NE <sup>1</sup> / <sub>4</sub> west of Pecos river Sec. 14, Twp. 16 S., R. 26 E.	4.00	1.33		of said drainage system, and the commincluded therein and a description of	such lands so	mend that said l included, togeth	ands be her with
NE¼, NE¼ SW¼, NW¼ nd E½ NW¼ except two acr- are in northeast corner for	•			Central Farm Securities Company of Minneapolis, Minn. W <sup>1</sup> / <sub>2</sub> NE <sup>1</sup> / <sub>4</sub> , E <sup>1</sup> / <sub>2</sub> NW <sup>1</sup> / <sub>4</sub> , SW <sup>1</sup> / <sub>4</sub> NW <sup>1</sup> / <sub>4</sub> ,			1000	the names and postoffice addresses of follows:			
y, all in Sec. 19, Tp. 15 S. R. , C. G.	6,905.25	2,301.74	22.40	N <sup>1</sup> / <sub>2</sub> SW <sup>1</sup> / <sub>4</sub> and NW <sup>1</sup> / <sub>4</sub> SE <sup>1</sup> / <sub>4</sub> Sec. 8, Twp. 16 S., R. 26 E.	8,410.00	2,803.33		Description SE¼ SW¼ Sec. 21, Twp. 15 S., R.	Nan		esidence
880 feet of NE¼ SE¼ Sec. th 880 feet of NW¼ SW¼ of and W½ NW¼ Sec. 24 m				Christian Womans's Board of Mis- sions, Indianapolis, Indiana. SE <sup>1</sup> / <sub>4</sub> NE <sup>1</sup> / <sub>4</sub> and E <sup>1</sup> / <sub>2</sub> SE <sup>1</sup> / <sub>4</sub> Sec. 8,		·		26 E. SW <sup>1</sup> / <sub>4</sub> SW <sup>1</sup> / <sub>4</sub> Sec. 21, Twp. 15 S., R. 26 E.	Albert E. Ingen Mrs. B. Jones	s, unknown.	i, Pa.
S., R. 25 E. Effie P.	7,351.45	2,450.47	0.00	Twp. 16 S., R. 26 and SW¼ NW¼ and W¼ SW¼ Sec. 9, Twp. 16 S., R. 26 E.	10,976.88	3,658.97	27.80	NW <sup>1</sup> / <sub>4</sub> NW <sup>1</sup> / <sub>4</sub> Sec. 28, Twp. 15 S., R. 26 E.		Lake Arthur,	N. M.
SE¼ and NE¼ Sec. 23, Tp. 25. National Bank of Gainesville,	9,175.00	3,058.33	0.10	Cockerham, Emma M. NE¼ Sec. 15, Twp. 16 S., R. 26 E. Cooper, John M.	7,835.00	2,611.68	12.20	NE¼ SE¼ Sec. 29, Twp. 15 S., R.		soll, Pittsburgh,	
12, SE 14 NW 14, N 12 SW 14, W 14 and W 12 SE 14 Sec. 31;	0.000			Lots 2 and 3, Sec. 4, Twp. 16 S., R. 26 E. Dendinger, J. R.	701.32	233.78	.20	26 E.	M.	dges, Lake Arth Mexico, Santa	
½ Sec. 32, Twp. 15 S., R. 26 E n, L. O. (Trustee) W ¼ Sec. 29 and that part of	34,035.07	11,345.02	57.00	W <sup>1</sup> / <sub>2</sub> W <sup>1</sup> / <sub>2</sub> Sec. 11, Twp. 16 S., R. 26 E. Draughon, H. E. and Culwell, Jodie	4,040.00	1,346.68		All of Sec. 16, Twp. 16 S., R. 26 E.	M.		
34 Sec. 30 in Twp. 15 S. R. which lies east of the right of the P. V. and N. E. Ry., Co.	4,262.63	1,420.87	170.10	M. W <sup>1</sup> / <sub>2</sub> NE <sup>1</sup> / <sub>4</sub> and E <sup>1</sup> / <sub>2</sub> NW <sup>1</sup> / <sub>4</sub> Sec. 29,	6 950 00	0.110.07		SE <sup>1</sup> / <sub>4</sub> SE <sup>1</sup> / <sub>4</sub> Sec. 18, Twp. 16 S., R. 26 E.	ith Boehme, T	albot, Cal., Lill	lie May
Lloyd G. NE 4 Sec. 29, Twp. 15 S., R.	2,825.00	941.67		Twp. 16 S., R. 26 E. Everest, J. H. W <sup>1</sup> <sub>2</sub> W <sup>1</sup> <sub>2</sub> Sec. 21, Twp. 16 S., R. 26 E.	6,350.00 6,082.10	2,116.67 2,027.35	12.60 47.10			Okla.; Dora M. Okla.; Estol	
ox, J. G. SW <sup>1</sup> 4 Sec. 30, Twp. 15 S., R.	1,670.00	556.67		Fairchild, O. M. NE <sup>1</sup> / <sub>4</sub> NW <sup>1</sup> / <sub>4</sub> west of Pecos river Sec. 11, Twp. 16 S., R. 26 and NW <sup>1</sup> / <sub>4</sub>				N <sup>1/2</sup> NW <sup>1/4</sup> Sec. 19, Twp. 16 S., R. 26 E. N <sup>1/2</sup> SW <sup>1/4</sup> NW <sup>1/4</sup> Sec. 26, Twp. 16	W. L. Gage, A	rtesia, N. MI	
E. N. NW ¼ Sec. 28, Twp. 15 S. K.	2,010.00	000.07	2.00	Nɼ and NE¼ SE¼ west of Pecos River in Sec. 14, Twp. 16 S., R. 26 E. First National Bank of Artesia, New	350.00	116.66		S., R. 26 E.	Ida Sparschuh, coln, Neb.	419 N. 10th S	St., Lin-
NE¼ NE¼ and part W. of iver NE¼ SE¼ Sec. 29, Twp. R. 26.	4,712.50	1,570.83		Mexico. W <sup>1</sup> / <sub>2</sub> E <sup>1</sup> / <sub>2</sub> Sec. 10, Twp. 16 S., R. 26 E. First National Bank of Gainesville,	7,851.50	2,617.17		E <sup>1</sup> / <sub>2</sub> NW <sup>1</sup> / <sub>4</sub> Sec. 29, Twp. 16 S., R. 26 E.	H. E. Draugho Jodie M. Culw	n, Marietta, Ok ell, Marietta, Ol	la.; and kla.
Lura B. W¼ and W½ SE¼ Sec. 24, 5 S., R. 25 E.	5,030.00	1,676.65	0.40	Texas. Lots 2, 3 and 4 Sec. 3, Twp. 16 S., R. 26 E. and Lot 1, Sec. 4, Twp. 16 S., R.				It appears from the report of t cost of the construction of said system ages caused thereby as reported by the	, together with	the amount of a	all dam-
11, Albert E. 3W ¼ Sec. 21, Twp. 15 S. R. NE ¼ NW ¼ Sec. 28, Twp. 15		1 k		26 E. Gage, W. L.	4,919.33	1,639.77	13.30	is Two Hundred Ten Thousand recommended in said report that said s	Dollars (\$210 um be raised by	),000.00) and the above asse	it is ssments
26. ., Mrs. B. SW ¼ Sec. 21, Twp. 15 S., R.	2,152.00	717.33	.40	Lots 10 and 11 Sec. 5, Twp. 16 S., R. 26 and N <sup>1</sup> / <sub>2</sub> NW <sup>1</sup> / <sub>4</sub> Sec. 19, Twp. 16 S., R. 26 E.	6,179.43	2,059.82	-	against the lands in said drainage dist teen (15) annual installments, the firs from the date of the confirmation of s	rict, and that t t installment to	he same be paid be paid five (5	d in fif- b) years
s, Chester C.	1,010.00	336.67	2.30	Grunmeier, H. J. E <sup>1</sup> / <sub>2</sub> Sec. 17, Twp. 16 S., R. 26 E. Hughes, G. C.	14,143.75	4,714.59	44.80	due each succeeding year thereafter un above mentioned amount immediately is that the said district be empowered to	ntil all are paid for the construct	l; and that to r tion of the said	aise the system
SW ¼ Sec. 25, Twp. 15 S. R. SE ¼ SE ¼ Sec. 26, Twp. 15 5.	2,473.75	824.58		SE <sup>14</sup> NW <sup>14</sup> and E <sup>1</sup> / <sub>2</sub> SW <sup>14</sup> Sec. 11, Twp. 16 S., R. 26 E. all west of Pecos River.	971.25	323.74	00	bonds, to be secured by a lien upon al in said district, in the denomination of	ll of the above of One Hundred	mentioned asse (\$100.00) Dol	ssments lars, or
City Life Insurance Company, City, Mo. E <sup>1</sup> / <sub>4</sub> and NE <sup>1</sup> / <sub>4</sub> NE <sup>1</sup> / <sub>4</sub> Sec. 25,				Horr, Mrs. M. J. NE <sup>1</sup> / <sub>4</sub> NW <sup>1</sup> / <sub>4</sub> west of Pecos River Sec. 11, Twp. 16 S., R. 26 E.	170.00	56.67		multiples thereof, at the option of the of six per cent per annum, interest pa redeemed by the moneys realized from	the above men	ually, said bond tioned assessme	ds to be nts, and
5 S., R. 25, Lots 1, 2 and 4, E <sup>1</sup> / <sub>4</sub> and NE <sup>1</sup> / <sub>4</sub> NW <sup>1</sup> / <sub>4</sub> Sec. 31, 5, S., R. 26.	14,877.10	4,959.05		Johnson, D. F. NW14 SW14 Sec. 3, Twp. 16 S., R.	10.00			that the semi-annual interest upon sai same become due; and that an order the assessments for cost of construction	of the court be on above mentio	entered providi ned be declared	a valid
hele, Albert Sec. 29, Twp. 15 S., R. 26. , A. C.	7,887.47	2,629.15		26 E. and NE <sup>1</sup> / <sub>4</sub> SE <sup>1</sup> / <sub>4</sub> Sec. 4, Twp. 16 S., R. 26 E. Kanaly, William E. and Lawrence A.	4,127.36	1,375.78	89.85	lien upon each and every lot, tract or as assessed by the commissioners, and state and county taxes.	easement of la d that the same	nd within said e be a first lier	district, a except
E <sup>1</sup> / <sub>4</sub> Sec. 13, E <sup>1</sup> / <sub>2</sub> NE <sup>1</sup> / <sub>4</sub> and E <sup>1</sup> / <sub>4</sub> Sec. 24 in Twp. 15 S. R. and W <sup>1</sup> / <sub>2</sub> NW <sup>1</sup> / <sub>4</sub> and NW <sup>1</sup> / <sub>4</sub>				N <sup>1</sup> / <sub>2</sub> NW <sup>1</sup> / <sub>4</sub> Sec. 20, Twp. 16 S., R. 26 E. King John A.	4,330.00	1,443.34		The attorneys for the said comm New Mexico. WITNESS my hand and the seal o			
Sec. 19, Twp. 15 S., R. 26 E. homas E.	10,370.00	3,456.68		SW <sup>1</sup> / <sub>4</sub> NE <sup>1</sup> / <sub>4</sub> and NW <sup>1</sup> / <sub>4</sub> SE <sup>1</sup> / <sub>4</sub> west of Pecos River Sec. 23, Twp. 16 S., R. 26 E.	1,105.00	368.33			ned) R. F. BA	LLARD, County LY PARSONS,	y Clerk.
440 feet of NE <sup>1</sup> / <sub>4</sub> SE <sup>1</sup> / <sub>4</sub> Sec. South 440 feet of NW <sup>1</sup> / <sub>4</sub> SW <sup>1</sup> / <sub>4</sub> in Twp. 15 S., R. 25 E.	1,886.05	628.68		Lawrence Ranch Company Care of W. C. Lawrence.	1,100.00	000.00					
, John 14 and SE14 SW14 Sec. 25, 5 S., R. 25 E.	4,349.23	1,449.73	244.75	W <sup>1</sup> / <sub>2</sub> , W <sup>1</sup> / <sub>2</sub> SE <sup>1</sup> / <sub>4</sub> and SW <sup>1</sup> / <sub>4</sub> NE <sup>1</sup> / <sub>4</sub> west of Pecos River Sec. 14, Twp. 16 S., R. 26 E.; also NE <sup>1</sup> / <sub>4</sub> Sec. 22, Twp. 16 S.,							
Minnie Z. E¼ Sec. 24, Twp. 15 S., R.	1,835.00	811.67	.40	R. 26, and W <sup>1</sup> / <sub>2</sub> and NW <sup>1</sup> / <sub>4</sub> NE <sup>1</sup> / <sub>4</sub> west of Pecos River Sec. 23, Twp. 16 S., R. 26 E.	36,222.95	12,074.33	194.70				
e, Meade L. (Trustee Drum sion Company, Kansas City, ri.				Mount, W. A. N <sup>1</sup> / <sub>2</sub> SW <sup>1</sup> / <sub>4</sub> Sec. 17, Twp. 16 S., R. 26 E.	4,041.25	1,347.07	37.50	NOTICE OF PUBLICATION.	Notice f	or Publicati	011.
SW <sup>1</sup> <sub>4</sub> , SE <sup>1</sup> <sub>4</sub> NE <sup>1</sup> <sub>4</sub> , N <sup>1</sup> <sub>2</sub> SE <sup>1</sup> <sub>4</sub> N <sup>1</sup> <sub>4</sub> SW <sup>1</sup> <sub>4</sub> Sec. 25, Twp. 15 S., S; also SW <sup>1</sup> <sub>4</sub> NW <sup>1</sup> <sub>4</sub> Sec. 25,				McClay, Owen Lot 14 and NE¼ SW¼ Sec. 5, Twp. 16 S. R. 26 E.	682.00	227.34	81.10	028901 Department of the Interior, U. S.	02	7051 033325 ent of the Inter	
5 S. R. 26 E. ugh, James I. E 4 and SE 4 SW 4 Sec. 30,	3,982.92	1,327.65	111.75	16 S., R. 26 E. McCormick, Enos P. NE <sup>1</sup> / <sub>4</sub> Sec. 20, Twp. 16 S., R. 26 E.	682.00 8,660.00	227.34 2,886.67	40.90	Land Office, at Roswell, New Mexico, July 11, 1917.	U. S. La N. M., J	nd Office at Ros une 22, 1917	well,
5 S., R. 26. , Fred B.	3,840.15	1,280.04	158.10	Naftel, John T. SE <sup>1</sup> / <sub>4</sub> Sec. 22, Twp. 16 S., R. 26 E. Overton, Henry J.	6,437.95	2,145.97	59.70	Notice is hereby given that Leoline Quitman Taylor, of Lakewood, N. M. who on July 31, 1914, made, Hd, F.	Notice is her	eby given that I	who on
E <sup>1</sup> / <sub>4</sub> west of Pecos river Sec. b. 16 S., R. 26. George E.	345.05	115.01	34.50	Lot 12, Sec. 5, Twp. 16 S., R. 26 E. Ramey, Millie L. E <sup>1/2</sup> W <sup>1/2</sup> Sec. 21, Twp. 16 S., R. 26 E.	1,010.00 822.50	336.66 274.18	1. 1. 1. 1.	who on July 31, 1914, made Hd. E. Serial No. 028901, for SW14 Section 13, Township 19 S., Range 25 E., N. M. P. Maridian has fled notice of intention	March 16, 191	3 and April 1	IO, 1917,
V4 of Sec. 32, Twp. 15 S., R.	5,320.00	1,773.32		Reed, James W. Lot 11, Sec. 4, Twp. 16 S., R. 26 and Lots 1, 2, 3, 6, 7,8 and 9; Sec. 5; Twp.				to make final three year proof, to	NE <sup>1</sup> <sub>4</sub> SW <sup>1</sup> <sub>4</sub> ; W <sup>1</sup>	033325, for E NE¼; SE¼NE 2, Township 18 S	1/4; N/2
SW ¼ and SW ¼ SE ¼ Sec. 13 ½ NW ¼ and W ½ NE ¼ Sec. Twp. 15 S., R. 25 E.	9,855.00	3,285.01	4.00	16 S., R. 26 E. Richardson, Charles A.	6,302.13	2,100.69	213.50	establish claim to the land above described, before J. W. Dauron, U. S.	25 E., N. M. notice of inten	P. Meridian, h tion to make fir	as filed nal three
rs, H. P. ec. 32, 'Twp. 15 S., R. 26 E. part west of Rio Pecos.)	7,527.00	2,509.02	.30	S <sup>1</sup> / <sub>2</sub> SW <sup>1</sup> / <sub>4</sub> Sec. 3, Twp. 16 S., R. 26 E. and SE <sup>1</sup> / <sub>4</sub> SE <sup>1</sup> / <sub>4</sub> Sec. 4, Twp. 16 S., R. 26 E. Schuckman, John P.	7,293.45	2,431.13	76.40	Commissioner, in his office, at Lake- wood, N. M., on August 21, 1917. Claimant names as witnesses:	year proof, to land above de	establish claim scribed, before	to the A. M.
Francis M.				Schuckman, John P. SE <sup>1</sup> / <sub>4</sub> Sec. 20, Twp. 16 S., R. 26 E. Snyder, Estate of G. W. Heirs: Edith Packers Lillie Mar. Do. Les Der Der	8,465.87	2,821.95	31.10	Gideon M. Boyd, Jr., Roy E. Hes- ter, George M. McDonald, William T.	office at Artes	Commissioner, ia, N. M., on July nes as witnesses	30,1917.
			1 10	Boehme, Lillie May De Jeer, Dora M.				Arnold, all of Lakewood, N. M.	Locarb E U	withesses	Constant of the
E14 and NE14 SE14 Sec. 19, 5 S., R. 26 E. , M. E. NE14 and NE14 SE14 Sec. 26, 5 S., R. 25.	1,855.00 4,666.35	618.34 1,555.45		Snyder. Admx. Estol Snyder. S½ SW¼ Sec. 17, Twp. 16 S., R. 26 E. and SE¼ SE¼ Sec. 18, Twp. 16				EMMETT PATTON, July 20 Aug 17 Register.	keld, William	orner, Margare J. Williamson, of Artesia, N. 1	George

STO DAY

4

3

.

4

-

\$

2

3

3

\*

.

•

.

2

lat P



W. B. Pistole and daughter

with them.

handsome new automobile.

cake Saturday afternoon Aug., was held in St. Louis.

weeks' camping trip in the children left today for a motor White mountains. They made trip to points in the mountains the trip by motor and had a and a stay of several days at most enjoyable time.

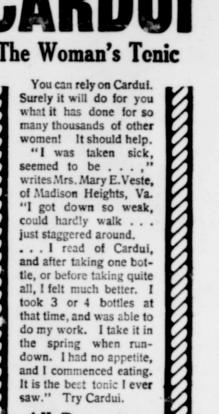
gone two or three weeks.

will enter the University this which all hopes are realized. The only heaven we can enwhose thoughts were less of self than how he could assuage his brother's grief, death

throughout the United States having

FRANCES LINELL

Artesia, N. M.



will soon occupy it as a garage daughter Leah left today for the life that unweighted by and salesroom for automo- Des Moines, where the latter dissapointment or despair in biles.

August Strauss returned Fall. Miss Merle Winfield acfrom Nebraska Tuesday after companied them and will joy is the one we have preparspending a few weeks visiting spend a month visiting rela- ed for ourselves. To the man tives in that city. old friends and relatives. The

climate there did not agree Mr. and Mrs. John McIlhaney with him and he hurried back and children left today in their to the good old Pecos Valley. car for Safford Arizona. The He also visited Missouri and Advocate joins the people of Illinois.

Artesia in wishing for them Mrs. L. M. Terrill, who is good fortune in their new epending the summer at Long home

Beach, Calif. writes enthusastically of the good times will meet at the Jonquille club she is having, and says she is much improved in health.

Miss Eleanor Griffes of Park- ing, playing bridge or rook. lion in the right he was a goldville, Mo. and formerly of The membership consists of en hearted gentleman. Clear Dayton is the guest of Mr. and eighteen couples, Messrs and in intellect, lovely in spirit, Mrs. George Threldkeld. Mrs. Mesdames Mark Corbin and and rich in the affectionate Griffes, Miss Grace Griffes and Rex Wheatley will be hosts and regard for the good of all, he Master James are spending hostesses at the meeting. the summer months at Light-The news of the death of heart Lodge, Troutdale in the-Louis Doerr of Carlsbad, was Pines, Colo. The Griffes famlearned Sunday morning with

ily have many friends in the

Pecos Valley who are glad to and sorrow from all who knew has County Agriculturist Knorr after two oclock Saturday night I did. And so, while our tears and wife are planning a de- at the Sisters hospital where are falling vainly about his lightful trip through the he has been cofined since Monmountains, making stop overs day of last week. Appendicitis ing, while upon his pure and in that cool and favored rest was responsible for his death. resort' Ruidoso, Cloudcroft, His father and brother were than the noonday sun, I be-

and home by El Paso. Miss with him when the end came lieve there is the flashing of Gladys Knorr will spend the and the body was shipped to time in Artesia while they are his former home in St. Louis. away.-Carlsbad Current. The N.U. T. club girls gave

The E. W. C. of Upper Cot a dance Saturday night at the tonwood met Thursday July 19 Jonquille club. It was a gay, at the Hartell Ranch. While happy affair attended by a the club worked on dresser large number of guests. The leave to us a fragrance of sweet pockets which were left over music, furnished by Mesdames recollections that we can alfrom the last meeting enjoyed Flamm and Noble, was exceed ways profit by and cherish in the music of the Victrola. After a short business meeting ingly tuneful. Many out of the years to come. It we can the girls went to the kitchen town guests were present. The do this, then he has left "t, which they served to the visiting coothers." money received, some forty-behind a heritage for the good that will go sounding down and made ice cream and sherb- money received, some forty- behind a heritage for the good

Next meeting will be at the day July 26.

Reporter.

expressions of general regret

home of Mrs. Summers Thurs- was used for the pleasure of endure. the boys of Company C.

senger of peace, with cheerful mien and tender hands to horses or cattle lead him to his well earned repose

As gentle as a prattling babe The Tuesday Evening Club as kind as a mother's love, as true as the Scriptures, as tennext Tuesday evening. The der at heart as the fresh petals evening will be spent in danc. of a bride's rose, as brave as a has said good-night and has gone to sleep. This world is purer that he has brightened it, manhood is higher that he has advanced it, Christianis clearer that he illuminated it. I am him. His death occured shortly so glad that I knew him as memory, Louis Doerr is sleep. sinwashed brow more dazzling the priceless gem of eternal redemption.

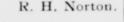
No more will we greet his friendly smile, or feel his warm handclasp, but the memory of his life ought to Albert Richards at Albuquer. the ages and scatter its blesque asking him to see that it sings as long as time shall

His friend Dr. J. J. C.

FOR RENT - Furnished ive boards for examination. apartment for light house- First army is to number 687,000 mer able to serve and without cause for

keeping. Frances Linell. exemption. Estimates of exempt.ons FOR RENT-To right party are made running up to 60 per cent of a nicely furnished bed room. those called out. If this holds ap-Close in. Inquire of Frances proximately true, then about 1,800,000 men will have to be examined to select Linell. the first increment of 687,000 men.

comes as a white-robed mes- TO TRADE-High grade German Coach Stallion for young




FREE BED ROOM to right par- Piano and Voice Instruction, ty. Two houses to rent, sell or exchange. Apply to E. A. Carlton, Ft. Davis, Texas, or W. M. Daugherity, Artesia.



Owners of Ford cars are advised to beware of "counterfeit parts." If your car needs adjustment bring it here where you will find reliable service with the complete mechanical equipment to give the highest quality of Ford service obtainable. All the Ford parts used are supplied by the Ford Motor Company. You cannot expect your Ford car to give the service and endurance you demand unless you have it cared for by men experienced in Ford methods, and when the car needs overhauling, no parts should be put in this car only "Genuine Ford Parts."

Many people over the country are selling counterfit Ford parts, but when you want Ford parts, come to an authorized Ford agent. On sale by

AUTO SERVICE STATION



that serial number were to be the first the Artesia Advocate called to appear before their respect By ARTESIA PUBLISHING COMPANY.

A. W. Henry ..... Editor

Published Every Friday.

This paper has been entered in the ostoffice at Artesia, New Mexico, as second-class mail matter.

subscription, one year ..... \$1.50 

Business Cards.

Finis L. Anderson, M. D. Eye, Ear, Nose and Throat Eves Tested for Glasses Hour 9 to 3, and by Appointment Office 309 N. Richardson Phone 1680 Roswell, N. M.

DR. T. E. PRESLEY

Specialist of the Eye, Ear,

Nose and Throat, of the firm of Drs. Presley & Swearingin, Roswell, N. M., will be in Artesia on the 7th of each month.

Mrs. Helena Adams Private Hospital

Artesia . . . N. M. Phone 225

> S. D. Stennis, Jr., LAWYER

CARLSBAD, NEW MEXICO Office in First National Bank Bldg. practice in State and Federal Courts.

J. B. ATKESON Lawyer. Practice in State and Federal

Courts.

Artesia, New Mexico.

JOS. O. GREENLAW Physican and Surgeon

Office Phone 230 Resident Phone 248 Artesia, New Mexico

J. G. Osburn W. B. Robinson OSBURN & ROBINSON LAWYERS Carlebad, N. M.

Rowe's "New Idea" Hog Oiler will kill the lice on your hogs.

Lice sap the hogs' strengthmake them weak-prevent their growing and fattening. One Gile Lice carry cholera and other 30 to 50 diseases into your hog pens.

Rowe's "New Idea" Oilers uses kill the lice-destroy their nits and eggs; make your hogs con- cated Oil tented. They eat less, grow faster, make you more money. For

This is the only practical Big Pigs valveless Oiler made. It's simple, strong, efficient. Does the work. Puts the oil on the hog "right on the itch." The price: It's right for a good Oiler.

Drop in. We want to tell you about Howe's "New Idea" Oiler. It is "The Oiler Without a Fault."

### Big Jo Lumber Company

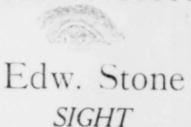
### Close Home Money to Loan

each, "I want you."

On Farms and City Property.

Fire Insurance

A. C. KEINATH, Artesia, N. M.



SPECIALIST Office: Mann Drug Company

Artesia, New Mexico -8-8-0-0-9-9-0-0-0-0-

of thousands of young men will respond cheerfully, enthusinstically or grimly as the case may be; and that the acid test will find no base metal in north, south east or west.

Once this crisis is met and passed; once we have recorded our first selective draft; once the first great sacrifice is made, the Rubicon will have been crossed and we will be brought together indissolubly, unitedly, hand in hand as a nation, committed heart, soul and life to this struggle which America has not only made her own, but which Fate has made America's. Our hand has not really been put to the plough until today. Now there will be no looking back; and now, more than ever before, will there be no trifling with the life-blood of America by enemies at home. The man who raises his hand against America now is raising it against the lives of the flower of the nation's manhood; and Ameri-In thousands of homes cans will fight for their own.

+ throughout the United States We believe that the people of America the hand of the will rise to the great test sober government will reach in and ly, steadfastly, bravely, having touch on the shoulder of a in mind always the sober, steadyoung man here, another one fast, brave unshrinking and there, one yonder; and the all sacrificing bravery of the voice of Uncle Sam will say to Frenchmen and Frenchwomen whose hands we are now pledg-In thousands of homes in ed to uphold; having in mind lear room First National Bank America will come today for the terrible toll which Belgium the first time the realization has paid; Belgium, whose that America is at war; that quick courage and redeemed there is a price to pay, a sacri- pledge stopped the tide of Gerfice to be made for saving De- man annihilation in its incipmocracy and Liberty for the iency; which gave France a big rubber company began in Decem world; that war for the pres- precious moment to prepare, ervation of our own American which gave England time to As late as September, 1905, he had his institutions isn't simply go. strike, and which as surely as ing to be a matter of liberty the sun rises prevented the pany. His training and success as a bonds and food conservation. downfall of civilization before We have no doubt that Am. the Hun.

erica will meet this, the first It is the greatest fight for the real test, nobly; as nobly as greatest ideals in the history of she has answered the call for the world; seeks no conquest, volunteers, the call for money, no territory, no reprisals, is dethe call for registration. We voted only to the perpetuation have no doubt that Spartan of a principle which this nation mothers will gulp down the believes lies at the root of all tears and smile; that hundreds human happiness.

More than that; America that in order to develop successful men this war to win it with all the

### **GOODRICH MANAGER** PRAISES SOUTHWEST



G. O. Simpson comes from Philadelphia to Manage Southwest Territory for Rubber Company.

KANSAS CITY, MO., July 23rd .- A great deal of history of our great south-west has been made alike by men who came here to seek fortune and by others the were sent here by reason of their capacities for doing big things.

most significant example of this latter instance is the recent appoint ment of Mr. G. O. Simpson as manag of the interests of The B. F. Goodriel bber Company in Kansas, Texas Oklahoma, Colorad ew Mexico, Oklahoma, Colorado estern Missouri and Southern No. raska, with his office in Kansas City. This territory is the largest in the United States, coming under the direct supervision of any of the Goodrich ranch Managers, and in this conne on it is interesting to note how the ig business institutions of today train their young men for such positions of Mr. Simpson's experience with the

ber, 1902, when he was second assistant first sales experience as the Boston Branch of the Goodrich Com sman did not pass unnoticed for in February, 1907, promotion came in hi ppointment as Assistant Manager of the Philadelphia office, at that time one of the most important posts in the or-

these years he had so upletely mastered the details and problems confronting an assistant man ager that he was advanced and became Manager of the big Philadelphia Branch which also had supervision the territory including Virginia, Mar und, Delaware, Southeastern Pennsylvania and portions of New Jersev.

It is an established and proven theory among the nation's big business men, the SE14 of Sec. 6, Twp. 20, S. Range town of Artesia, Eddy County, State

Map, showing land by sections and description of soil, climate, 5 gallons extra heavy machine rainfall, elevations, tempera- oil \$2.00. Bring your can. ture etc., Postpaid One Dollar. Grant Lands Locating Co. Portland, Oregon.

#### Notice of Sale Under Attachment

Notice is hereby given, that under and by virtue of an order and decree made and entered, by the Justice of the Peace in and for Precinct No. 6, Eddy County, New Mexico on the 11th day of April, 1917, in the case of Paul Whitted vs Otis No 2598 on the civil docket of the Malcolm, No. 760, a suit pending before the said Justice of the Peace, I ing goods and chattels to the highest 2 trunks of goods packed for shipment; 8 boxes of goods packed for shipment; I laundry basket of goods packed for shipment; and 1 flat crate of goods packed for shipment, to the highest and best bidder for cash, for the purpurpose of satisfying said order and costs of the suit and the further cost

of making this sale. The sale will be made on the 14th day of August, 1917, at 10:00 o'clock, A. M., at the old Cement Laundry Building immediately West and near the R. R. depot, in the town of Artesia, Eddy County, New Mexico, within said Precinct.

In Witness Whereof, I hereunto set my official signature this the 11th day of June, 1917.

John N. Hewitt, Sheriff of Eddy County, N. M.

By M. Stevenson, Deputy. -13 9.3

### In the District Court, Eddy County, New Mexico.

J. B. Montgomery, Plaintiff,

John J. Smith and Nancy J. Smith, Defendants.

No. 2637.

State of New Mexico to John J. Smith and Nancy J. Smith, Greeting: notified that a suit has been filed gether with all and singular the against you by J. B. Montgomery, lands, tenements, heriditaments that the objects of the suit are to re- belonging or in anywise apcover on a promissory note in the pertaining, or so much theresum of \$3331.07, with interest at the of as may be sufficient to realize the rate of 10 per cent from date, the 14th day of April, 1915, payable to Byron Banta and transferred to the plaintiff the costs and expenses of this sale. and for a decree foreclosing a mort- Now, therefore, the undersigned gage deed given to secure the said note and interest, covering the  $W_{2}^{1/2}$  at the front door of the office of the of the SW14 of Sec. 5 and the N16 of undersigned, A. C. Keinath, in the

26, E. N. M. P. M. Eddy County, N. of New Mexico, at ten o'clock in the

#### CHEAP? YES-

Joyce-Pruit Hardware.

In The District Court, County of Eddy, State of New Mexico. Peoples Bank & Trust Co., Plaintiff,

Eva M. Frisk, Ida B. Frisk, Defendants.

No. 2598

Notice of Mortgage Sale.

Notice is hereby given that in cause District Court of Eddy County, State of New Mexico, wherein the Peoples will offer for sale and sell the follow- Bank and Trust Company is plaintiff and Eva M. Frisk and Ida B. and best bidder for cash, to-wit: 4 Frisk are defendants, which is a suit barrels of goods packed for shipment; for the foreclosure of a certain mor' gage upon land and premises hereinafter mentioned, and in which said cause final decree and judgment was rendered on the 11th day of May 1917 in said court in favor of the plaintiff as follows; for the sum of Ten Hundred Fifty Dollars and judgment in the sum of \$136.86 and Eighty Cents (\$1050,80), together with interest thereon at the rate of

10 per cent per annum from the 30th day of April 1917, until paid and for the costs of this suit including the costs and expense of this sale.

The amount of said judgment with interest (exclusive of costs and expenses of sale) as provided in said decree to the 20th day of August 1917, to the date of rale hereinafter mentioned is to wit: the sum of Ten Hundred Eighty Two Dollars and

Seventy Five Cents (\$1082.75). The undersigned was by virtue of said decree appointed Special Master to sell the following described property to pay the above mentioned judgment to wit:

That certain land and premises lying and being situate in Eddy County, in the State of New Mexico and better described as follows towit: The Northwest quarter of the Northeast quarter and the Northeast quarter of the Northwest quarter of section 7 in township 17, South range 26 East, N.M.P.M. Also the engine and You and each of you are hereby pumping ontfit located thereon tostyled and numbered as above, and and appurtenances thereun to amount so due plaintiff under and by by virtue of said judgment, including will on the 20th day of August 1917



E. B. Bullock FEED, FLOUR, COAL and SEEDS Alfalfa Hay

The Flies will soon Buzz,

soon speck your rooms, and spoil your food. You will find a good Screen

Door very nec-

essary to exclude these pests. You will also need Lime for sanitary purposes.

## Kemp Lumber Co.

Phone 14.

mighty power of our inexhaustible resources, of our free people, of our dauntless spirit, of our brains, our brawn, our immortal traditions. This is no forlorn hope business; it is the great southwest territory was fit definitely and certainly to end a cruel world-wide strife and kill forever a vast and almost unbelievable menace to human welfare. In the bright lexicon of our national youth there is

### NOTICE.

### State Engineer's Office.

Number of Application 0211. Santa Fe, N. M., June 18, 1917. Notice is hereby given that on the 11th day of June, 1917, George Riggs of Lower Penasco, County of Chaves, State of New Mexico, made application to the State Engineer of New Mexico for a permit to Change the the oil fields." Place of

Penasco river, for the reasons as set forth in the statement and exhibits accompanying the application; right no such word as fail; we canto the use of the water being repre- uot and will not fail; and it is sented as having been acquired by reserved for us to come fresh beneficial use

The appropriation is to be changed from the N. E. 1/4 N. E. 1/4 N. W. 1/4 have borne the burden and and N.W. 1/4 N.W. 1/4 N. E. 1/4 Sec- heat of the day, to throw our tion 30, Township 16 S., Range 17 huge energy into the scale East, 2.75 acres to 1.20 acres in the S. against an enemy whose ex-W 1/4 N.W. 1/4 N. E. 1/4 and 1.55 haustion has already begun acres in the N.W. 1/4 S.W. 1/4 N. E. 4, all in township 16 S., Range 17 East, Section 30.

Any person, firm, association or 'And let every mother and corporation deeming that the grant- father, sister and brother and ing of the above application would be wife and sweetheart, think truly detrimental to their rights in these things over when half a the water of said system shall file a complete statement of their objec- million husbands and lovers tions substantiated by affidavits with say "goodby," to strike Amerthe State Engineer and serve a copy ica's first great blow for freeon applicant on or before the 17th dom. day of September, A. D. 1917, the date set for the Engineer to take this application up for final consideration unless protested. In case of protested applications all parties will be given a reasonable length of time in which to submit their evidence in detail or arrange a date convenient for a hearing to take testimony. Appearance is not necessary unless offi-cially advised by letter from the State Engineer.

James A. French. State Engineer. 7-6 7-27

rive them added responsibilities from time to time. This has been particularly true of The B. F. Goodrich Rubber Company, for like Mr. Simpson, pra tically every official of this big com pany made his start in an inosition at the factories at Akron.

When a change in the management o contemplated Goodrich officials decide that such responsibilities should res with a man who had given evidence being able to cope with and shoulder them, and still have a capacity for doing even greater thing

In an interview, shortly after coming to Kansas City recently, Mr. Simpson 1917. "Like other easterners I had said: heard a great deal of the great so west, but back in Pennsylvania and the castern states where the industries are so thickly settled, I had no idea of the nmense resources of this territory Imagine my surprise, when after travel-ng, practically through the big steel ills and business sections of the east n my first trip here, to find that the mthwest is really ation not only in the production o rains but of oil. The wheat fields of the east in comparison with those of the southwest are mere 'war gardens' Serial No. 040689, for W1/2NW1/4, Sec.

scribed, before A. M. Thomas, U.S. and vigorous, after our allies have borne the burden and Martin Yates, Jr., Arthur H. Horner, all of Artesia, N. M. July 13-Aug. 10. and whose defeat is absolutely sure.

who, on April 30, 1917, made Hd. E.

-Santa Fe New Mexican.

The Government Needs Farmers as Well as

William J. Gushwa, Isaac W. Floyd, Floyd L. Rupert, Lowery H. Reed, all thousand Acres of Oregon & of Dayton, N. M. California Railroad Co. Grant Lands. Title revested in United States. Large Copyrighted July 13- Aug. 10-

M. containing 160 acres of land. And you are further notified that and sell the above described real es.

NOTICE FOR PUBLICATION.

040689

New Mexico, July 10, 1917.

C. Doss, of Artesia, N. M., who, on

May 24, 1917, made Additional Hd. E.

ship 17 S., Range 25 E., N. M. P.

M., on August 13, 1917.

Claimant names as witnesses:

Mark A. Corbin, Charles H. Hudson,

NOTICE FOR PUBLICATION.

032045

Department of the Interior, U. S.

Land Office at Roswell, N. M.,

NOTICE is hereby given that

EMMETT PATTON, Regis

July 9, 1917

Emmett Patton, Register.

Department of the Interior,

U. S. Land Office at Roswell,

Notice is hereby given that Wilbur

such cases.

New Mexico.

7-13 8-3

(seal)

unless you answer herein or other- tate and premises to pay and diswise enter your appearance, on or charge said judgment and all costs before the 3rd day of Sept. 1917, of said suit and said sale actually judgment will be rendered by default accrued and to accrue, to the highest against you, as is provided by law in and best bidder for cash.

A. R. C'Quinn, Clerk

The terms and conditions of said The plaintiff's attorney is J. B. sale are; the purchase price of said Atkeson and his postoffice is Artesia, sale shall be paid in cash.

forenoon of said day, offer for sale

In Witness Whereof I have here-Witness my hand and the seal of unto set my hand and seal this 13th the Court this the 13th day of July, day of July A. D. 1917.

A.C. Keinath. Special Master.

July 20 Aug 10

#### Notice for Publication

020899 Department of the Interior. U. S. Land Office at Roswell, N. M.

July 11, 1917. Notice is hereby given that Sarah E.

Rogers, of Lakewood, N. M., who, on Nov. 24, 1909, made Desert Land Entry, Serial No. 020899, for SE1/SW1/4. Sec. 11; and NE14NW14, Section 14, Meridian, has filed notice of intention to make final three year proof, to Township 19 S., Range 26 E, N. M. P. establish claim to the land above de- Meridian, has filed notice of intention to make final proof, by purchase, to establish claim to the land above de-Commissioner, in his office, at Artesia, scribed, before J. W. Dauron, U. S. Commissioner, ic his office, at Lakewood, N. M., on Aug. 20, 1917.

Claimant names as witnesses: Don F. Lyman, Herbert E. Steadman, Joseph H. Baker. Ira M. Whitworth, all of Lakewood, N. M.

Emmett Patton, Register. July 13-Aug. 17

### Notice for Publication

032737 Department of the Interior U. S. Land Office at Roswell,

N. M. July 10, 1917.

Leander Thomas, of Dayton, N. M., Notice is hereby given that Arcadio Hernandez, of Dayton, N. M., who, on Serial No. 032045, for S½NW¼; and April 10, 1917, made Hd. E. Serial No. N½SW¼, Section 8, Township 19 S., 032737, for SE¼SE¼, Sec. 8; E½NE¼; Range 25 E., N. M. P. Meridian, has and SW4NE4, Section 17, Township filed notice of intention to make final 19 S., Range 25 E., N. M. P. Meridian, three year proof, to establish claim to has filed notice of intention to make the land above described, before A. final three year proof, to establish M. Thomas, U. S. Commissioner, in claim to the land above described, his office, at Artesia, N. M., on Au- before A. M. Thomas, U. S. Commissioner, in his office, at Artesia, N. M., on August 13, 1917.

Claimant names as witnesses: Leander Thomas, David S. Martin, Hattie J. Stallings, Arthur A. Kaiser, all of Dayton, N. M. Emmett Patton, Register July 13 - Aug. 1).

gust 13, 1917. Fighters.

