THE ENTERPRISE

AND PECOS TIMES

VOLUME XL. NUMBER 38.

PECOS, TEXAS, FRIDAY, MAY 6, 1921.

Gompers, Labor Leader, Takes Bride at 71

\$2.00 PER YEAR, \$1.25 FOR SIX MONTHS

BIG EXPENDITURES SHOW FAITH OF DEVELOPERS IN PECOS OIL FIELD

Expenditures for development in the Pecos field during the past year on section 80, block -1, W. & N. W. will mount to considerable over a mil- railway survey, in Loving county. lion dollars, and while no exact With J. F. Leonard, later the Bell-statistics are available there are Reeves Company, on section 18, those who declare that this sum will block 2, H. & G. N. railway survey, mount up to more than two millions. in Reeves county.

Total investments in the Pecos! With the Texas Plains Oil Comfield in the line of leases would pany to drill a well on section 6, amount to such a stupendous sum block 2, H. & G. N. railway survey, in that it would be folly to endeavor Reeves county and a second well on to obtain a reasonable estimate.

ried on and the one which has the With the Texoiland Syndicate on credit is that of the Arthur-Pitts county, Texas. Oir Company of Texas in Ward coun- With the Hatfield-Kelsey Syndicate ty. This concern as worked on four to drill six wells in blocks 30 and 31, operations with considerable over 5 .- in Crane county. to difficulties in unknown formations a well on the Edwards ranch in Crane and the necessity of providing water county. of these wells has mounted until in- versity lands in Andrews county, cluding the cost of the drilling tools, Texas. ling interest, will amount clost to a poration to drill on block 54, townhalf million dollars,

represent in itself practically an in- ty. vestment from \$10,000 to \$20,000 ac- With the Ira Bell Oil Corporation cording to the number of tools used on section 14, in block 59, township in the operations and some of these 2. in Culberson county. rigs have materials that would bring | With the McKenzie Basin Exploitatheir value to a point over the high tion Syndicate, on section 20, in block

property of the drilling company on University lands in Andrews county. deep tests, although in a few cases the contractors furnish the tools.
The latter is generally the case in drilling a shallow well.

Another big investment which will mount well into the hundreds of thousands of dollars is that of the Sunshine Oil Corporation which has erected three standard derricks and has drilled on five wells. This work is now being cared for by the Federal Service System, a Minneapolis organzation, and their investment in the field has been big.

The reason why a longer time is required to drill in a new or widely scattered territory, and why the cost there is generally greater than in a known and proven territory is sometimes a mystery to the investor who is not acquainted with the practical work of an oil country. These conditions exists, however, but these socalled "wildcat" investments . carry with them the opportunity for much greater profit as in contrast with the few acres held by the campanies drilling in a highly developed field companines in this territory have, practily without exception, big acreage that may be proven by their operations and with consequent opportunities for huge profits in drillong the acreage, and the opportunity to establish themselves as pioneer's big companies' in a new field.

The longer time is required because the known formations of the highly tion of the large audience. developed field permit the operator to figure out beforehand the number of the evening and delivered his inwater shutoffs he will be required to structive and appreciable remarks in make, the amount of casing neces- his usual inimitable and eloquent sary, and the number of tools requir- style. H. G. Pinkston, possibly the ed to drill to the expected depth. In oldest citizen of Pecos, was presented wildcat field the operator never knows how many water strata he may of his fifty years membership of the find and consequently is usually un- order in good standing. There was able to order casing economically because he may order either too much er too little and he faces a loss either tertainment and the lodge votes its way. However, s stated above, the grateful appreciation for all who potential profits of pioneering opera- helped to make this anniversary celetions are so large as to justify the additional expenditure.

More than fifty operations have been started in the Pecos territory. Many were started financed for shallow well drilling and when they failed to get the shallow oil were stopped until some of the better financed companies had penetrated the earth

aragraph in this field.

rilled in the Bell well, and the Bell iterests have been instrumental in etting considerable additional deelopment in this territory and have cured drilling operations or conacts to develop with the following

With the Los-Pecos Syndicate on ction 20, in block 2, H. & G. N. ilway survey, in Reeves county and Waship 2, in Culberson county.

section 3, block 4. University lands in One of the biggest campaigns car- Andrews county, Texas.

greatest amount of footage to its section 2, block A-19 in Andrews

000 feet of hole to their credit. Due | With Mefford's Syndicate to drill

and fuel by hauling and by pipe lines, Wth the Wright and Hadley Syndithe usual lot of the pioneer, the cost cate to drill a well in block 12, Uni-

which are the property of the dril- With the Indian Prairie Oil Corship 1, in Loving county.

Considerably more than a score of With the Surety Pteroleum Cor-

2, H. & G. N. railway survey, and a oil field, that the record might be and Dr. Tucker selected the location As a usual thing the tools are the second well on section 2, in block 4, kept straight, it is well to here re-

was large and the guests voted the faith in oil being developed there. odge a royal host. After the supper the members and their guests repaired to the Rialto Theatre where a free entertainment of moving pictures was given and the public invited.

The management generously donated the use of the theatre to the lodge, of which Mr. Wasserman is a member, and the house held a capacity audience. Three of the films depicted interesting scenes of the Odd Fellow's Orphans home which also admits aged dependent members, and widows of those departed. The home is at Corsicana and the surroundings and scenes at this institution engaged the attention and apprecia-

Clem Calhoun was the orator of with a jeweled medal as emblematic nothing to mar the pleasure and success of both the dinner and free enbration a success.

There was a change in the postoffice at Toyah effective last Sunday. far enough to determine to what Mrs. Mary Tinnin resigned on acepth it would be necessary to go. count of failing health and Robert With this knowledge some of the Lee Parker was appointed to her maller companies can then refinance position. Parker has held the posind plan to drill to the proper tion of mail clerk on the Texas and Most of these operations have years. The thorough training and investigate some sulphur lands in declares he will stay in Pecos until at about 500 feet. pent from ten to twenty-five thou- practical experience of Mr. Parker in Reeves and Culberson counties and it comes in a real oil field. in the original operations. the postal service should guarantee through the active part taken by Mr. thers have raised this amount to to the patrons of the office a very ef- Howard Mr. Tinally organized the started the oil ball rollling in the and seventy-five thousand, and ficent administration. It is to be hop- Standard Operating Co. and they Dixieland country and has done is believed that taken all-in-all ed the department will realize that spent some two hundred thousand much to make things lively in the at investors have shown their con- the Toyah office is entitled to a more dollars when Mr. Tinally discovered Pecos oil field. As will be seen by dence in this territory by invest- commodious office and a more attraction and after spending the derricks in this issue he has ng the amount estimated in the first tive location and it might be suggest- much time himself looking over the caused many wells to be started and proper authorities.

BOLL WORM COMMISSION

consisting of Mr. McDonald of the on the oil possibilities of the Pecos Commissioner of Agriculture's office field were: Dr. Erickson, Dr. Fischer for rain. We were favored last night with hole. Waiting arrival of pump beat Austin and two others appointed who has since passed away, Dr. Bose, a light shower and this afternoon with fore testing production. by the governor, held a public meet- Dr. Udden, Dr. Hudden and Dr. another. We need a good precipitation to ing at the court house this morn- Tucker. Dr. Hudden as State geologist, help the farmers and stockmen. From ing to hear evidence under oath re- passed on leases secured by Alfred well on section 34, in block 59, lative to the nature and extent of Tinally, B. T. Biggs and Jon. B. boll worm infestations in Reeves Howard before the organization of



Samuel Gompers, President and founder of the greatest labor body in the world, the American Federation of Labor, and now seventy-one years old. has taken to himself a new bride. He was married this week in New York. The bride was Miss Gertrude Neussheler, of Zanesville. O, thirty-eight years old. The photo shows the happy pair as they started a on their honeymoon.

standard rigs have been erected in poration to drill in section 40, in this territory. Each one of them block 56, township 3, in Reeves countries that the block 56, township 3, in Reeves countries that the block 56, township 3, in Reeves countries that the block 56, township 3, in Reeves countries that the block 56, township 3, in Reeves countries that the block 56, township 3, in Reeves countries that the block 56, township 3, in Reeves countries that the block 56, township 3, in Reeves countries that the block 56, township 3, in Reeves countries that the block 56, township 3, in Reeves countries that the block 56, township 3, in Reeves countries that the block 56, township 3, in Reeves countries that the block 56, township 3, in Reeves countries that the block 56, township 3, in Reeves countries that the block 56, township 3, in Reeves countries that the block 56, township 3, in Reeves countries that the block 56, township 3, in Reeves countries that the block 56, township 3, in Reeves countries the block 56, townshi STRAIGHT REAL PIONEERS ARE NAMED

In giving a history of the Pecos field by having this editor print some way had his choice of the territory five thousand circulars which he inspected by his geologists. I. O. O. F. Lodge No. 650 gave proposed using in an effort to get a drill started this side of Toyah seen that B. T. Biggs is one of the a banquet to their wives, families and Lake, some eight or nine miles south ploneers and The Enterprise made a bailer was caught under the bend. Frevent any delays. sweethearts on the Court House of Pecos. Mr. Biggs abandoned the diligent effort to secure his photogrounds Wednesday evening. The idea at that time because he failed graph that it might appear in this to loosen the bailer and they in turn well, after the first few hundred feet banquet was held at the usual supper to get some very much desired leases. edition,



ALFRED TINALLY

ed that the Toyah Chamber of Com- Pecos country paid out of his own got first blood when the Bell well No. The Dixieland Syndicate which merce take the matter up with the pocket some fourteen thousand dol- 1 flowed the pure oil last spring lars to the following noted geologists which started the biggest influx of to look over and designate the best people Pecos ever had. structures and make reports of their findings. Geologists who did work The Pink Boll Worm Commission, for Mr. Tinally and passed judgment With the Hawkeye Pecos Syndi- county. The farmers were instructed the Sunshine Oil Corporation which

of the Laura well.

After this Mr. Tinally disposed of cord that some nine years ago when his interests in the Standard Sulphur The Enterprise was moved from Co. the Cleveland Manganese Co. and Toyah to Pecos that B. T. Biggs then has since devoted his entire time showed his faith in the Pecos oil Sunshine Oil Corporation. He in a and attention to the interests of the

From the above facts it will be

hour and the salads and cakes were This put a crimp in his operations for Attorney Inc. B. Howard, who fished out later in the afternoon, prepared and donated by the families a time when he decided to wait to see posed for the picture which carries and no drilling operations will be of the members. A beef was killed if later these could not be secured. his name in this edition was looking and served in appetizing style and At that time Mr. Biggs stated to the his very meanest and is a good likethe members flatter themselves that Enterprise that if these leases were ness of this prominent attorney at ed and the new installed. the tables were generously filled with secured he would a once begin dril- times, but The Enterprise is free to good things to eat. The attendance ling for oil as he had the utmost admit that usually it does not do him justice. The picture shows him Later on John B. Howard induced to be about 100 years of age when other wells of the field this week was he is only ninety-nine, but the as follows: photographer did not have time to retouch the photograph and every 2, block 2, H. & G. N. Reeves coun-He is also one of the pioneers in the with Electric Magnet tool, invented oil field because of the fact that he by Slack Bros. at 880 feet. induced the real pioneer of the field,



JNO. B. HOWARD

Mr. Alfred Tinally, to come to Pecos and he started the ball to rolling which put Pecos on the map for keeps. That Mr. Tinally has unbounded faith in the Pecos country as an oil field is shown by the fact that he has turned down attractive Pacific railroad for a number of Alfred Tinally to come to Pecos to fornia and other noted oil fieds and propositions in the Tampico, Cali-

LIGHT RAIN

indications north we may expect a rise in the Pecos river. Water for irrigation from that source is not plentiful.

THE VERY LATEST REPORTS OF DEVELOPMENT IN PEGOS OIL FIELD Reeves County.

A heavy gas pressure that shot a flame thirty feet from the derrick, and which at times filled the derrick house with gas clouds that have the appearance of steam. has been found in the Bell No. 1, during the past

Rapid time has been made on the well and the hole has been pushed down from 1730 feet to 1830 feet with the gas growing stronger apparently every foot of the way. The estimates of the amount will run over a rate of one million feet a

The drill has been working in a very hard anhydrite most of the way, by inactive. although one break of a heavy gumbo that it is heavily saturated with gaso- be set before drilling is resumed. line and kerosene and burns readily and if the flow were sufficient could of the gas near the mouth of the cas- produce. ing and earry it away, the fame burning meanwhile without hurting the sulphur smell, as is the case with ly shut down waiting for supplies. many gases found in this country. and has every appearence of coming direct from an oil pool.

bottom of the string, caused when down 550 feet. the casing slipped, has caused a deci- A care load of ten inch casing for the heavy work,

The bend in the casing caused a short fishing job on Tuesday when The string of tools were sent down carried on until the new casing arrives, then the old string will be pull-

This well is on section 20, block 2, H. & G. N. vailway survey.

The latest word received from the

Los Pecos Syndicate, lot 6, section

ment Co., section 29, block 2, H. & after their other interests in the felt. C. N. railway survey. Drilling at 396 feet. Ten inch casing set in

lime at 880 feet. Pecos Angeles Oil Co., scrap 68, block 2, H. & G. N. drilling at about 650 feet.

wind storm.

Texoiland Syndicate, section 6, drilling at 900 feet.

string of heavier 814 inch engine and knocking the other fellow. underream from 1940 to 2250 feet. is to be rethreaded at the wall. mation when stopped at 29

going down to 2500 feet or more part can readily be corrected. with 32- pounds 81/2 inch casing, then

Grogan No. 1, Sunshine-Federal

about 350 feet n red beds. Toyah shallow Oil Company No. titles. 1, 44-57-7, drilling at 400 feet. No.

2, 221-13, H. & G. N. drilling at 140 feet. Troxel-Parker & Hancock, well standing several hundred feet in oil at 1950 feet. Managers making

financial arrangements to put well on pump and make thorough test. J. R. Cox 17-59, school, drilling No. 2, as offset to No. 1, which found a new shallow sand at 303 As we go to press indications are good feet. Oil in latter well standing in

> C. L. Burns, et al. 8-59 school, of oil at 200 feet level. To drill 11 to 4 battery of five wells.

Loving County. Toyah-Bell No. 2, C. H. Willough- of Pecos Hi

some oil saturation.

Pinal Dome Oil Company, 23-62-55 school, drilling at below 100 feets with big standard rig.

Ward County. River No. 2, Arthur-Pitts

Company of Texas, 25-33 H. & T. C. drilling at below 1,000 feet with big artesian flow of water shut off Soda Lake, Arthur-Pitts Oil Company of Texas, 197-34 H. & T. C. temporarily shut down while manage ment makes new plans for ereco tions after inability to set comments

The Valley well of this company and the Stratten well, are temporari-

bridge at 1977 feet.

Malita, Trans-Pecos Oil Co., 2005 was found. This gas is in the par- 34 H. & T. C. new string of term lance of the oil man, "wet." That is, inch casing being taken to well to Culberson County.

Owens No. 2, 16-92 school, drilling probably be converted into casing- in black lime below 800 feet. Some head gasoline. When the flame is showing of oil at that depth, but burning one may pick up a handful not enough to warrant attempt to

Owens No. 1, 2-91 school, fishing job at 575 feet, and Lewis Jones hand. This gas does not have a Syndicate, 24-101 school temporari-

Jeff Davis County... Tatum, 14-59-8, W. D. Wadding ton contractor announces that need A bent length of casing at the ed casing is now enroute.

sion on the part of the management needed for the Trans-Pecos well of of the Dixieland Syndicate to pur- section 206, block 34, H. & T. C. surchase a new string of 6 and 5-8 vey, Ward county, has reached? inch casing of the thirty pound Barstow and is being taken to weight. The present casing is twenty location. Another car of 81/4 inches pounds to the foot and due to the casing is following this car on the accident is believed to be too light road and is expected within a few days, and Mr. B. J. O'Reilly, Tree manager states that they will be hear in readiness for eventualities and to

The structural conditions in this were caught. Both were however, where a great deal of quick sand was encountered, have been regarded very favorable. Mr. O'Reilly has given considerable attention to regain the well during the past few days and has cleared the ground in all directions from the derrick, rehabilitated the bunk houses and dezrick, and has shown his confidence iz the prospects by having an earthers

reservoir built near the well. Messrs. P. A. Cooney, August Sievers and Dr. Charles K. Comments officers of the Pecos Valley Officers wrinkle in the facial lines are shown. ty, fishing for lost underreamer lugs Syndicate which holds the land on which the Helen S. well is drifted are here from Chicago this week in-Helen S. Texas Drilling & Develop- specting the property and looking

CONCERNING TITLES

It has been brought to my attended tion that certain persons have, ber Hawkeye-Peces Oil Co., section newspaper advertising or otherwise. block 55, township 4, Reeves coun- been circulating statements to ty, erecting derrick. Drilling to be effect that ninety per cent of real resumed at 670 feet by Longwell & estate titles in this territory. Son on completion of derrick. Old "bad," and The Enterprise has derrick blown down during recent quested an expression from me in regard to this.

All such statements are unqualifiblock 2, H. & G. N. Reeves county edly and malfeiously false, and checked up, are apt to be found as-Laura Sunshine Federal interests, sued by persons who specialize 17-4 H. & G. N. preparing to set new boosting their own proposition by

I have lived in Pecos City nearly Casing will probably be carried to sixteen years and all of this tires a depth of 2500 feet if oil is not have been engaged in the Real Estate. found at a lesser depth. Old string and Abstract of Title business, am thoroly conversant with the title drill was in a lime and amount for- of every tract of land in both Reeves and Loving counties, and can say Alfred Tinally, president of the there are very few of these titles Sunshine Corporation and J. Van incurably bad. Most of these titles Clark, manager of The Federal Ser- are in good shape, and of the comvice Co., are determined to make paratively small number which may the Laura a real deep test. They are not now be merchantable, the greater

This field has undoubtedly had the to 4600 feet with 6 3-8 inch casing, usual quota of crooked operators, if oil in paying quantities is not found some of whom resort to "fake" or forged abstracts as well as fase and misleading statements to effect sales. interests, 15-2 H. & G. N. drilling but the majority of those selling lands and leases here are high-classes Grogan No. 2, Sanshine-Federal and reputable men, and if purchasers would use reasonable caution there would be fewer complaints of "bad"

R. C. WARN. President, Pecos Abstract Co., Inc.

WINS THREE GAMES

The Pecos High School ball tears played three games at Midland last. week and were victors in all three car

the games. First game against Midland Hi was drilling at below 120 feet in search won in walk-over style by a score of

> Second game with same opponents resulted in a score of 18 to 1 in favor

by in charge; usning for bit lost at | Third game Pecos Hi against Bar-Clem Calhoun has returned from 2990 feet on Wednesday. Drill'is racca Club, score 6 to 2 in favor

With the Toyah-Bell Oil Company covers all of Reeves county.

restrictions as last year. This action the state of Texas as on the 17th.

day of April, 1918. Alfred Tinally an eastern business trip.

in dark gray lime at that depth with Pecos Hi.

DURHAM

tobacco makes 50

good cigarettes for

What conditions exist to excuse a

California has a half crop and is

jumps over the moon. At home here

It might be well to remember that

the onion buyer is an hombre with in-

telligence. The mere fact that he

has the job for some other man, or

The onion growers need to consult

The American Robacco G.

The State of Texas.

Court of Reeves County, on the 29th day of March, 1921, by Max Krauskopf, Judge of said Court, against W. J. King for the sum of Ninety-five (\$95.00) Dollars and costs of suit, in cause No. 1225 in said Court, styled R. S. Lewis versus W. J. King and placed in my hands for service, I, E.

Texas, described as follows, to-wit: Northeast quarter of the Southeast quarter of section thirteen block 56, Public School Land, Reeves County, Texas. The land herein levied on being 200 acres more or less, and levied upon as the property of said W. J. King. And on Tuesday, the 3rd, day of May, 1921, at the Court House door of Reeves County, in the Town of Pecos, Texas, between the hours of ten A. M. and four P. M. I will

And in compliance with law, I give this notice by publication, in the English language, once a week for three consecutive weeks immediately preceding said day of sale, in the paper published in Reeves County. WITNESS my hand, this 29th day

E. B. KISER, Sheriff Reeves County, Texas.


Grove's Tasteless chill Tonic is simply has the kale of his own to buy with, Iron and Quinine suspended in syrup. So is prima facie evidence that he is able | pleasant even children like it. The blood to walk alone. Now, why should this needs QUININE to Purify it and IRON to Grip germs by its Strengthening, Invigor-

DODSON KILLING


Don't sicken or salivate yourself or paralyze your sensitive liver by taking calomel which is quicksilver. Your dealer sells each bottle of pleasant, harmless "Dodson's Liver Tone" unler an ironclad, money-back guarantee that it regulates the liver, stomach and bowels better than calomel without making you sick-15 million

ASPIRIN

Name "Bayer" on Genuine



Warning! Unless you see the name Bayer" on package or on tablets you are not getting genuine Aspirin prescribed by physicians for twenty-one years and proved safe by millions. Take Aspirin only as told in the Bayer package for Colds, Headache, Neuralgia, Rheumatism, Earache, Toothache, Lumbago and for Pain. Handy tin boxes of twelve Bayer Tablets of Aspirin cost few cents. Druggists also sell larger packages. Aspirin is the trade mark of Bayer Manufacture of Monoaceticacidester of Salicylicacid.



Agent For

DICK PEARCE BROS.

EXPERIENCED RIG BUILDERS

PLETE RIGS. MATERIAL. RIG IRONS, OR LA. BOR CONTRACTS

> PECOS, TEXAS PHONE 69

SHERIFF'S SALE

County of Reeves

By virtue of a certain Execution issued out of the Honorable Justice's B. Kiser as Sheriff of Reeves County, Texas, did, on the 29th day of March, 1921, levy on certain Real Estate situated in Reeves County,

All of the interest of W. J. King in the Northeast quarter and the sell said land at public vendue, for cash, to the highest bidder, as the property of said W. J. King by virtue

cabbage from Harlinger, Texas, to a and has allowed himself to get scar- of said levy and said execution. Enterprise and Pecos Times a newsnot going to be able to ship even those, on account of a prohibitive of March, 1921.

we have a decreased acreage, with By

A TONIC

Grove's Tasteless chill Tonic restores Energy and Vitality by Purifying and Enriching the Blood. When you feel its strengthening, invigorating effect, see how it brings color to the cheeks and how it improves the appetite, you will then appreciate its true tonic value.

CALOMEL HABIT

Purity Vaccine

GET OUR FIGURES ON COM.

METHODIST CHURCH MAY 8TH. 11 A. M.

SPECIAL MUSIC

MOTHER'S DAY

Ladies Quartet-"Always Remember Mother," by Mesdames Butler, Collings Jordan and Faust.

Solo-"Mother's Hymn," by Mrs. Lillian Butler.

Sermon Subject—"Mother," Text, II. Tim. 1:15

CARNATIONS

A Carnation Will Be Given to Each Person Attending th Services In Honor of Mother.

AUTOMOBILES

An Automobile Will Be Sent To Take Any Mother To This Service. Phone M. Kerr, 76, or F. B. Faust, 250.

THE PECOS HOTEL

UNDER NEW MANAGEMENT

MRS MAYME PAYNE OF ARDMORE, OKLAHOMA, HAS TAKEN CHARGE OF THIS HOTEL AND SOLICITS THE PATRONAGE OF OUR HOME PEOPLE AND THE TRAVELING PUBLIC

SPECIAL DINNER ON SUNDAY AT NOON

Send \$50 For 5 Leases

Here's a chance to play the PECOS FIELD over a wide area for small investment.

Five tracts in 5 and 2 1-2 acre blocks, selected locations. near drilling wells, in Reeves, Loving and Ward Counties: 17 1-2 acres, commercial leases, for \$50 cash, and 2 payments \$25.00 each, in 30 and 60 days. Certificate of Title of Pecos Abstract Company furnished, showing perfect title.

Send \$50.00 cash; your tracts set aside and receipt mailed same day remittance received; first comers get best selections. Reference: Pecos Valley State Bank, Pecos.

W. W. DEAN

PECOS, TEXAS


Bargains In Acreage: Send 25c For Big Map.

DAILY DELIVERIES OF ICE.

Starting Monday May 2nd our ice wagon will make house to house call. Ice Cards will be distributed and same to be placed where driver may read amount desired each day. All those not having ice books may obtain same at our office. 500 pound books \$6.25; 1000 pound books \$12.50.

PHONE 41

PECOS POWER AND ICE COMPANY



"Purina" Made the Difference.

FQUAL in laying ability. But the hen on the right was fed a common grain ration while the other was fed Purina Chicken Chowder and Purina Hen Chow. Grains have lots of material for yolks, but far too little for whites. As they can't lay yolks only, grain-fed hens lay fewer eggs.

Purina Poultry Chows

form a complete ration, containing material for an equal number of whites and yolks. They get the most out of your hens, and cut the feeding cost perdozen eggs.

More-Eggs Guarantee

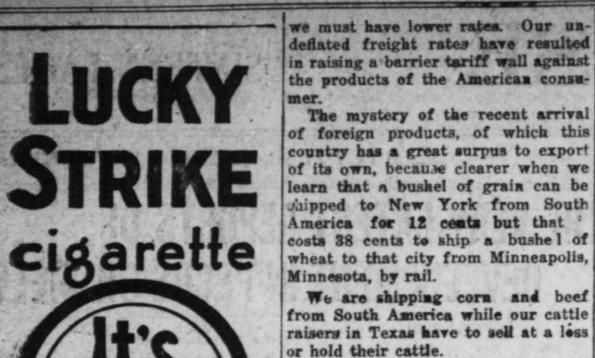
You get your money back if Purina Chicken Chowder and Purina Hen Chow, fed as directed, don't produce more eggs than any other ration. Why should you put off a trial when we take the risk?

Delivered promptly by



Checkerboard Bags

Feed from





RAILROAD RATES **AND THE PRODUCERS**

The following article from the have been the greatest losers, the exist right now. Alpine Avalanche relative to freight freight rates are almost double to rates and what it is doing should be what they were before the war. We read by every true American. While have seen the remarkable spectacle the railroads are clamoring for of the country's products fall in price freight rate, unless the market lower wages to its employers it is tremendously, while freight rates going up on rates. They have used have went skyward. the nonsensical method of raising And now, when the country is the thrip and scald rot both playing rates until our people are compelled struggling to return to normal condimerry hob with the yield in every to let their products rot in the field tions, and when it feels called upon quarter of the field. The distribubecause the freight rates plus the to help feed starving millions of the tion facilities are better far than last cost of production and marketing East, was no time to boost freight season, and only one fly is in the That is the commodity out of reach of rates to a point where the producer soup. That is the lack of buyers in The consumer and they are using has to sell his products below cost of the field at this time. mothing more than necessities. Here production! The farmer and the catswhere the Republicans have an tle raiser are being bankrupted so apportunity to redeem themselves by that the railroads may be able to pay making an effort to see that the interest and dividends. How about farmers and stockmen are not bank- the farmer and cattle raiser? rupted in order that the railroad may make a good dividend. The article

follows: traffic will bear have made a dif- ing among the onion growers of buy onions when the farmer is doference of one million freight cars southwest Texas. It is a trouble ing his level best to pull the market ating Effect. 60c. in the amount of the country's which occurs more or less often, and to a lower figure for the buyer. shipping. Six months ago there was is distinguished by such symptoms as Shirts and shoes still cost money, a million cars. On April 1st this seeing pink elephants in all wool even though cotton and cowhildes are year there was a half million surplus white silk pajamas taking a walk on the free list.

of cars. This means that a half mil- with a yellow humming bird to keep The onion gro tion cars now stand idle on the side- from drinking an onion cocktail. tracks. There is no more convincing In other words, it is a case of funk, tion has been worse than now, and argument that before we can have a The onion grower is confronted with the farmers holding out for \$4,00 .-

Italy is selling its lemons in this

country, while our lemon raisers find

theirs rotting in the orchards. We

get wheat from Canada and Argen-

tine, eggs and poultry from starv-

At the same time sheep from our

ranges, fruits from Florida and

California and vegetables from Texas

and the South have been sold in the

big market for less than enough to

Bareley 25 per cent of the cabbage

eted. Freight charges on a car of market for a half crop of onions,

had about \$75 for their labor. On scare at this time? Let us review the

livestock by which American raisers facts on the onion market as they

commission merchant at Hastings, ed to death over it.

crop of Southern Texas can be mark-

Nebraska, was \$425. The growers

pay the freight.

ing China, potatoes from Norway.

ONION LIMBERTAIL Railroad rates higher than the An epidemic of limbertail is rag- man tear his shirt running around to Enrich it. Destroys Malarial germs and

a nerve specialist. The onion situa-

revival of business the country over the unusual problem of finding a Exchange.

NATIONAL PETROLEUM **DEVELOPERS**

Organized January 22, 1921, by the Oil Developers in the Pecos Valley Operating From the City of Pecos An Unincorporated Association Without Capital Stock.

PURPOSE

This organization has for its purpose the forming of a more perfect union among the Oil Developers; promoting a spirit of co-operation and a common interest; providing a Forum or Clearing House for the exchange of beneficial ideas and experiences; dissiminating general information calculated to protect the interest of the investing public, and tiding in the work of this Association; inculcating fair and ethical principles în mutual business dealings; and fostering good will and better social relationship among its members.

MEMBERS

Arthur Pitts Oil Company Ivan C. Bell L. R. Cox ElPaso-Saragosa Federal Service & Dev. Sys. Inc. Haileybury Oil Company Hufty-Smith Company Los Pecos Syndicate Monroe Slack Oil Company Pecos Angeles Oil Company E. L. Stratton Texas Drilling & Developing Company Trans Pecos Oil Company Jack Well Oil Company . Texoiland Syndicate

Mutual Operators Company Arrohead il Company Bell-Reeves Oil Company Dixieland Syndicate Finley-Anderson Guarantee Oil Company, B. M. Hatfield Matador Petroleum Company E. O. Olds Pecos Natural Oil Company Sunshine Oil Corporation Teyah-Bell Oil Company C. R. Troxel J. R. Lee Pinal Dome Oil Company

OFFICERS

J. VAN CLARK, President D. J. BRADY, First Vice-President IRA J. BELL, Second Vice-President


JNO. B. HOWARD, Counsel B. J. O'REILLY, Secy. and Treas. E. A. BRAAK, Asst. Secy and Treas.

DIRECTORS

IRA J. BELL B. M. HATFIELD E. L. STRATTON L. W. ANDERSON C. R. TROXEL ARCH BELL

GUY L. GOODWIN IVAN C. BELL JAMES SUUTHARD

This Association invites any Company, Syndicate or Individual actually engaged in drilling operations or contemplating drilling to become affiliated for their own personal benefit and interest.



STRATTON WELL

SECTION 25, BLOCK B-19, PUBLIC SCHOOL, WARD COUNTY. SPUPDED IN ON LINCOLN'S BIRTHDAY. NOW DOWN 151 FEET.

WAY DOWN EAST GEOLOGICAL SURVEY SHOWN AT THE RIALTO

to capacity on both of these oc- vey. Five thousand ample for this." ly discussed, easions and although the prices of A letter from acting Director! The intervention of the Federal. everybody was satisfied as to the experience with Reservoirs in the Southwest, it is expected, will tend favorable criticisms of the characters the Red Bluff site. are educated up to good music, good as possible with \$5,000," literature and good plays. The that glitter of wealth the charming able recommendation by the secre figure of Lillian Gish as Anna Moore tary of the interior, for the build stood out like a dainty wood violet ing of this dam. strayed among a hot house bouquet of gorgeous orchids. Space forbids LAUNCHING OF THE an extensive review of the play which was rich in its settings, perfect in its construction and loved by one and all who saw it.

COMMITTEES NAMED

tion at the Chamber of Commerce an oil supplies. The Pecos was namroom on Wednesday.

Snelson. Jr., Grandfalls, and D. W. the government made the calls. Bozeman, Pecos.

Finance: T. B. Pruett, Pecos, W.

mittees: R. B. Thurston, Barstow; tion of their patriotism as a just tri-Dean, Pecos.

for the reservoir and to report at triumph. a special meeting to be held in the Chamber of Commerce room next Monday afternoon at 2 o'clock.

A steam shovel is now at work ed site of the dam.

Habitual Constipation Cured in 14 to 21 Days

city in Texas to have the opportunity geological survey of the Red Bluff situation without, however, lending of witnessing D. W. Griffith's famous Reservoir to which the interested encouragement to speculation, acpicture, at the Rialto Theatre, Mon- parties would contribute \$5,000 as a cording to a White House announce-Pecos, at the Ralto Theatre, Mon- preliminary payment was submitted ment today. day and Tuesday nights. That the to Congressman Hudspeth who wired The decision to have the board lovers of good moral entertainment Director Davis of the Reclamation contribute toward the relief of the among our people will cheerfully re- Service and received the following agriculture producers was arrived at spond to programs worth while, has reply: "Necessary next steps in-following conferences between the been exemplified by the recent vestigation Red Bluff resevoir is President, Governor Harding of the symphony concert and the Griffith thorough geologic examination by board and other Treasury officials, production. The theatre was filled qualified expert of Geological Sur- at which the situation was thorough-

admssion were higher than usual, Morris Bier recites. "Due to past Reserve Board in the South and expenditure. "Way Down East" was Pecos Basin proposed additional ones materially to strengthen the farmers' presented on a high class plan the are open to serious suspicion re- position, help them to continue to same as Mr. Griffith's "Birth of a garding their water tightness. . carry stock for which no market can Nation" and the large audience on This is particularly true where at present be found. Large numbers both nights were profuse in their gypsum is in evidence, as it is at of loans, especially on cotton, made

people. For a picture film production examination and opinion by an ex- be floated on the basis of the present to carry a well trained and extensive pert geologist. For such a report the markets. orchestra is something out of the \$5,000 would be ample but it is ordinary in West Texas, but this very likely before reaching a final film does it, and the beautiful conclusion, the geologist would stipurenditions were appreciated by our late for extensive borings, test pits loans, and rediscount rates have been people who love good music. The and other work. Such operations patronage of the theatre on the oc- are expensive and, of course, not easion of this presentation shows contemplated to any considerable that the best people of Pecos extent in what Mr. Davis has in mind

Congressman Hudsneth, has writcostumes presented a brilliant scene ten the Chamber of Commerce if of fashion's creations. There were the suspicion as to leakage could be no "fake" stage effects, the wonder- removed and the fact established ful gowns unfolded to view in the that it would hold water it would great ball room scene, and in all be a long step in securing a favor-


NAVAL SHIP PECOS

The navy fuel ship "Pecos" was that the Federal Reserve Board could launched at the Boston navy yard a come to the aid of the producer, it few days ago. This ship, which has was emphasized that the board's rea capacity of 2,275,000 gallons of laxation of regulations would be for fuel oil, 219,400 gallons of gasoline the sole purpose of rescuing the and 700 tons of ammunition, besides South from its present embarrage-SAND LAKE RESERVOIR a limited cargo, is equipped to supment and that neither the board nor ply ships while under way at sea. any other branch of the administraply ships while under way at sea. any other branch of the administra-She is also an armored vessel capable tion will adopt a policy of encouragof defense and attack. The complete ing speculation. No speculative loans Special committees were appoint supply plant of the Pecos is an innov- are to be made nor will any funds ed at the weekly meeting of the gen- ation in naval construction and will be advanced on commodities held for eral executive committee in charge help to eliminate the necessity of speculative purposes under existing of the Sand Lake Reservoir proposi- battle ships docking at a port to take loans, it was stated. ed in recognition of the quick action The committees are: Engineer- of our citizens and of Reeves county The Quinine That Does Not Affect the Head ing: W. N. Yates, Barstow; L. R. in subscribing for liberty bonds when Pecos went over the top at every call and the navy department has not I. Burkholder, Barstow; C. C. Dorr, forgotten it. Our good citizens, many of whom were pinched when they Contract and Organization Com- subscribed, will accept this recogni-J. H. Boogher, Grandfalls; W. W. bute to their efforts to send food and clothing to the many friends and The engineering committee is to relatives over there, in order that investigate the plans already drawn democracy and freedom might

HOSPITAL SITE

Henry M. Eaton, manager of the on the outlet canal from the propos- West Texas Chamber of Commerce writes Walter N. Sutheland, secretary as follows: "The committee of Public Health Service. working on the hospitalization plans, has before it some 400 offers of sites through-"LAX-FOS WITH PEPSIN" is a specially- out the country in addition to proprepared Syrup Tonic-Laxative for Habitual perties now in the hands of the govotly but ernment. It is now making a tour to induce regular action. It Stimulates and of inspection of the government Regulates. Very Pleasant to Take. 60c properties, after which it will make a study of the other proposals."

BELL WELL NO. 1



S. W. 1/4 SECTION 20, BLOCK 2, H. & G. N. SURVEY. TAKEN

SOON AFTER OIL WAS STRUCK AT 656 FEET,

SARAGOSA NEWS

Mr. Carswell motored to Pecos Monday.

Mrs. Martha Adams spent Saturday and Sunday at Fort Stockton. C. M. Honaker spent Tuesday in

Pecos attending court. Mrs. Kena Conaly was among the

Pecos visitors Saturday.

Mrs. Gould of Balmorhea was the guest of Mrs. Fred Strode Danday. Mrs. H. R. Brannon and children of Fort Stockton are visiting her mother, Mrs. Martha Adams for a few weeks.

Miss Ivy Carpenter went to Pecos Monday to meet her sister, Miss Annie, who has been at Forney, Texas for the past few weeks.

Mr. and Mrs. V. E. Pruett were down from Balmorhea Sunday visiting with friends.

Misses Inez Harbert, Mable Black and P. A. Harbert motored to Pecos Saturday evening to attend the show.

RESERVE BOARD TO AID SOUTHERN FARMERS BY EXTENDING CREDIT

OF RED BLUFF SITE Washington, April 26.—Through relaxation of the regulations of the Washington, April 26 .- Through washington, April 26. Federal Reserve Board, the administration hopes to bring a large The distinction of being the second A proposition to commence a measure of reief to the agricultural

on the basis of high prices are now who enacted the simple story of plain | "The next logical step is to get an maturing, and if renewed at all must

> Will Help Credits. Many of the banks, it has been complained, 'have refused to renew high. Both of these questions were taken to the White House by a delegation of Southern farmers last week urging the action which has just been decided upon, and in addition, asking that the Federal Reserve

> Banks reduce their rediscount rate. To a Southern delegation last week, the President, while assuring the Government's co-operation, said to have pointed out that it would be difficult to draw the line between reduced interest rates and deflation. and stated that the question would have to be given further study by the

Government officials. To Help South

In announcing the decision today

TIVE BROMO QUININE is better than ordinary Quinine and does not cause nervousness nor ringing in head. Remember the full name and look for the signature of E. W. GROVE. 30c

NOTICE

All Land Lease, Permit Holders and Royalty Owners

who are interested in development of the field in the vicinity of Section 8, Block C-20, public school lands, Reeves County, communicate with Arro-HEAD OIL COMPANY, Pecos,

Permit Holders

If you want to block in your acreage and prove it up thru a well to be drilled in above vicinity advise us fully in your first letter what you have, give full description first letter.

ARROHEAD OIL COMPANY

Reeves County Oil Lease

Exchange

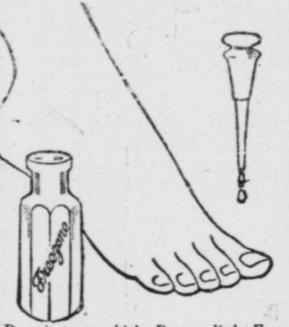
Large and Small Tracts Near Wells

I. E. SMITH,

Manager PECOS, TEXAS

LIFT OFF CORNS!

Apply few drops then lift sore, touchy corns off with fingers



sone on an aching corn, instantly that corn stops hurting, then you lift it right out.

A tiny bottle of Freezone costs but a few cents at any drug store, but is sufficient to remove every hard corn, soft corn, or forn between the toes, and the calluses. without soreness or irritation.

Freezone is the sensational discovery of Cincinnati genius. It is wonderful.

No Worms in a Healthy Child

All children troubled with Worms have an unhealthy color, which indicates poor blood, and as a rule, there is more or less stemach disturbance. GROVE'S TASTELESS chill TONIC given regularly for two or three weeks will enrich the blood, improve the digestion, and act as a General Strengthening Tonic to the whole system. Nature will then throw off or dispel the worms, and the Child will be in perfect health. Pleasant to take. 80c per bottle

Insurance means protection. Protection means quick payment of losses. That is our motto. If you loose, we pay. For lowest rates see E. L. Collings, Insurance.




A new top on that ear will make it look like a new one.

I can furnish different grades and different price

Call and see our work and get our prices.

We are here to please you in quality, price and service.

Remember we do vulcanizing, and sell gas and lube, and have free air and water for our customers.



Pecos Vulcanizing Company

PECOS, TEXAS

ARTHUR E. HAYS

THE PECOS OIL MAN Phone 44

Office Upstairs in First National Bank Building

I have moved and am now prepared to serve you better than ever in OIL AND GAS LEASES

FOR

IRRIGATED FARMS AND REAL ESTATE SEE ME!

LAWN TENNIS GOODS



We have the largest line of Lawn Tennis Goods ever brought to Pecos, and our prices are right.

CALL AND SEE US

CITY PHARMACY

We also have a complete line of all the makes of Safety Razors, Shaving Soaps, Cold Creams, Etc. In fact we can fully supply your wants.

PRUETT LUMBER CO.

Twenty-five years experience in Pecos should give us an idea about how to supply your wants. We are always on the job. Lumber prices have hit the bottom. Now is the time to get ready for the next oil boom which is expected daily.

ALL KINDS OF BUILDING MATERIALS.

MRS: D. A. DODDS

LANDS AND OIL AND GAS LEASES—FIVE ACRES TO FIVE HUNDRED ACRES

MRS. D. A. DODDS

PECOS, TEXAS

THE DALLAS NEWS

Keep up with the oil news of the Trans-Pecos Field by reading The Enterprise.

JOHN T. McCLURE Circulator at PECOS, TEXAS

blished 1897; Recres County Record, es-1918; consolidated Nov. 23, 1912. The absorbed Pecos Times June 1, 1917.

PUBLISHED EVERY FRIDAY JOHN HIBDON BITOR, OWNER AND PUBLISHER

in the office not later than Wednes e Year, \$2; Six Months, \$1.25.

THE AMERICAN PRESS ASSOCIATION



AS TO ADVERTISING

The Enterprise would much prefer which will not stand as to facts, but on the other hand of The Enterprise family. not essay to censor and rewrite wants it distinctly understood launched at the Navy yard in Boston West Texas, where the people are during the year. 'Of the 30 eight and certisements given it by the public, that it does not stand back of ad- a few days ago, we presume the being discriminated against, the were received by profession and 22 verticers, guaranteeing anything they ultra literateurs of the back bay population is 90 per cent white by certificate. Of this number two may claim.

make unless he has the facts, crooked river. The Bostonians could MISS MARGARET at is a big statement at that.

The statement to The Enter- fares. price that "10 per cent of the titles are GOOD," and if they do not know TEXAS TOWNS FOR BETTER shining mark" and that was verified record made who in the name of common sense does? Abstractors of Peeas admit, however, that unscrupu-Jens dealers in remote parts of this other states have sold and made title to leases that never existed, they giving such descriptions as do exist in either of these counties. If this is what this advertiser is driving at he may be correct as to selling leases outside of the state and not identified with Pecos the last issue of the Colorado Record such beautiful terms. She was coninterests. The Enterprise does not has he following timely thitorial: believe that there is an oil lease helder or dealer in Pecos who would Texas are waking to the fact that always lived true to the teachings of extrempt to sell acreage that did not the Lone Star state must take her her Savior the best she could. From for an indefinite stay in Denver. carry with it a good and valid title. place among the states of the Union early childhood she was frail and her Colo. There were dealers here last spring that stand highest in educational health began to fail about seven

one to look into the title of anything following: they purchase, but the statement that was made in this advertisement does

THE ENTERPRISE

A correspondent writes to know, Where in bell is that oil adition von were going to print." The Enterprise could not tell him without anowing his former address, or making a scientific research, but will intions him if he would look around we could probably borrow a conv from some of his neighbors as The Enterprise goes everywhere.

reform some of the people that purposes. Good schools can not reforming so badly. For in- come any other way. Also, before a stance; the fellow that throws up his community can have the best of tat at news that a well drilling for schools, it must provide the best has come in dry and yells with all buildings and enough of them, and might-"I told you so." Also the then equip each building with the messimist and knocker everywhere best equipment. The best workman and in every line. The world has no in any line can not do the best work ased of the knocker. The reformer without the best equipment, and it could do no greater work than to would not be expected of him in any convert him into a booster .- Alpine line except teaching. Avalanche.

dozen such reformers and work to where they fail to think that just any seep them busy for some time to old building and any kind of equip-

THE DIGNITY OF LABOR

Remember, my son, you have to work. Whether you handle a pick or Texas have recently voted building ging an auction bell or write funny bonds and an additional maintenthings, you must work.

the rest of their lives without work are the men who work the hardest. Don't be afraid of filling yourself with overwork. It is beyond your power to do that on the sunny side of thirty. Men die sometimes, but it is because they quit work at 6 p. m. and don't get home until 2. a. m. It is the interval that kills you, my son. The work gives you an appetite for your meals; it lends solidity to your simbers; it gives you a perfect and grateful appreciation of a holiday.

There are young men who do not work, but the world is not proud of bem It does not even know their twenty-five years. Mr. Buchholz's father varied knowledge of almost innumerwomes. It simply speaks of them as is still living there. Mr. and Mrs. Chris able subjects and, in addition, be wil-Se-and-so's boys." Nobody likes Ritz are in the party. A good old German ling to work long hours and put up them. The great, busy world does not know that they are there.

Sc find out what you want to be and do, and take off your coat and do it. The busier you are, the less harm you will be apt to get intr. the sweet. er will be your sleep, the brighter and happier your holidays, and the better satisfied will all the world be with stops the Couch and Hea

SCMETHING OF WHICH TO BE PROUD.

but instead of 5000 copies being year a total of \$42,000 and through printed, 15,000 is being printed of apportionment received from the Judge Gibbs presiding. The only 3t* more every line of type in The Enter- the amount she paid in. There is a printed and folded in The Enterprise county. In this county we are pay- posed of:

the limits of the county.

Based an Abstractors' proof." of ancient Choctow and Kickapoo was certanily a humdinger. This is a serious charge for any- tribe of redskins and means well apply this name to most any of Recor Abstracters have this week their down town business thorough-

Wichita Falls, \$300,000; Mineral She visited home at entervals for tion. Wells \$45,000; Haskel, \$75,000.00; she was much attached to her loved Weatherford, \$200,000; Electra, ones. The end came Sunday morn- for Fort Worth to attend the meeting \$125,000; Stratford, \$40,000; Abilene, \$300,000; Paris, \$200,000, etc."

realize the importance of the best schools than the people of smaller towns? One thing at least the people of the larger towns have realiz- friends for she had appeared no moving picture business there and ed, that any community which has the best schools must secure them by voting upon itself bonds to build Why don't the reformer get busy houses, and a tax for maintenance

However, the indications are that There is a great need in Pecos for Texans are fast coming to the point ment or none at all is good enough for their schools. They are beginning to demand the best and they know that the only way to get the best is to pay for it.

A number of small towns in West If you look around you, you will ance tax, but we have not the exact data at hand just now, having nothat the towns of West Texas are taking the lead in this matter in Texas. Colorado is going to be the forefront of this procession.

FREDERICKSBURG CELEBRATION

week for Fredricksburg where they will attend the seventy-fifth anniversary of the settlement of that county. The entire colony came here at the time from Germany. The celebration is held once every but he must have an extensive and reunion is expected and it is hinted the with many inconveniences. He must cellars of all the oldest inhabitants were well stocked with good old German joy before prohibition went into effect.

To Cure a Cold in One Day

THE INJUSTICE OF IT.

From Colorado Record. So far as this editor's knowledge "Mitchell county paid into the big edition of a Pecos paper ever more than was apportioned back to it published—that of the Pecos Times, for school purposes," Hon. R. M. March 3rd 1910, which contained 32 Chitwood of Sweetwater stated in an pages, the entire issue being 5000 address at the Booster meeting here copies. This paper was set up, Tuesday night. "Nolan county paid printed, folded and stapled in Waco into this fund a total of \$30,000 in and shipped to Pecos in boxes ready school taxes and received back to hand out. This weeks Enterprise through apportionment only \$17,000, contains only half the number of or \$13,000 less than she paid in. Hoppages as that edition of the Times kins county paid into this fund last Machines in The Enterprise office owner recently refused \$200 per acre owned by the proprietor of The but this same land is listed at two years in the penietentiary. Enterprise. The entire edition was \$10 per acre on the tax rolls of the office on machinery owned by the pro- ing taxes on our land on a basis of something like one-third o its actual Every citizen of the town should selling value." These and other feel proud that such a shop as that startling statements made by Mr. of The Enterprise is confined within Chitwood gave more convicing evidence to the charge made by West Here it might not be out of place Texas that we're not getting a square o state that this edition was gotten deal from the balance of the State. out with the regular force, who have This is one of the gross discrimina- sustained. also taken care of a good share of job tions that must be removed. If printing during the interim. To Mr. Mitchell county pays into the State week. Walter N. Sutherland, the only one fund \$20,000 in taxes, the children of outside the regular force to have a this county should be entitled to hand in this edition, The Enterprise \$20,000 in apportionments. Chitwood is greatly indebted for valuable further showed that those counties weeks Enterprise headed "A years' getting the cream of the State school following paragraph appeared: fund are composed of a large negro contingent consulted their "Brown- American born. Wonder why P. Neff are on the grounds now."

JOPLIN PASSES AWAY

It has been said "Death leaves a No school, no blacksmith shop, no in our midst recently when the angels printshop, no other business concern came and bore away the spirt of Miss can do its best without the proper Margaret Elizabeth Joplin, oldest equipment. The Enterprise has as daughter of Mr. and Mrs. Frank Jopgood an equipment for printing as lin. Miss Margaret was born in any shop in Texas located in a town Navarro county, Texas, September 5. even much larger than Pecos. Our 1893, came with her parents to Pecos schools in Pecos are fairly well when she was about fourteen years the week. equipped but there is still room for of age where she has endeared heradvancement and in time we will get self to many friends who speak of it. As regards educational matters the loveliness of her character in verted at the age of nine, joined the It would seem that the people of Missionary Baptist church and has for whom he could not say as much. matters. If one reads the newspa- years ago and much of the time since Bryan are expected home from a sanitariums under the treatment of in East Texas. "Voted bonds for school purposes the best physicians for tuberculosis Cisco has recently voted \$250,000 procurable, for her parents did not han and Bud Turner will spend next ing, May the 1st, 1921 at Sunny of the Grand Lodge of the Knights ple of the larger towns more fully fears for her future in eternity, but in-law at Cisco.

with a smile on her placid face. family were present. Her brother, here was destroyed by fire. Frank, to whom she was much attachin the Baptist church Tuesday after- many years. noon at four o'clock by Rev. J. M. Mr. and Mrs. Tinally came in friends.

There were many and costly floral She is survived by her parents, two brothers and one sister to whom The Enterprise extends deepest sym-

NO PLACE FOR FAILURES

The farm is no place for the man who has made a failure in the city, unless he has special qualifications which fit him for farm life. Those who are chornic failures in the country would do well to consider the for there they will find some job more in keeping with their capacity. Th re are many city jobs which re-Mr. and Mrs. C. E. Buchholz left this quire no executive ability; no special or technical knowledge-nothing but muscle and a willingness to be direct- Texas. ed by others. It is different on a farm. There a man, to be successful. must not only have executive ability. be an all-round man both physically respondence solicited. Will show prosand mentally.

Every "back to the farm" movement should be discouraged. Producthis issue, on page 11, section 2. 38-tf tion is now greater than the world

weed out the incompetents on the farms and give' them jobs in the city. There would be less low grade, guarantee all titles to lands advertis- Texas. goes there has been only one real State school fund last year \$6,000 poorly packed farm products to bear ed by me in The Pecos Enterprise, the market and a greater quality pro- and to any other lands subsequently duction which would command better advertised and my listings show more prices .- Farm and Ranch.

CONVENED MONDA

District Court convened Monday. 4241/2 Main St. Little Rock, Ark. 23this issue of The Enterprise. Further- state \$86,000, or more than twice criminal case brought up was the State vs. W. L. Connally, charged prise edition was set on Linotype arm in Hopkins county for which the with selling mortgaged property. He was convicted and sentenced to serve

The following civil cases were dis-

Polly and Ed Hollebeke vs. T. and P. Ry. Co., verdict for plaintiff and damages assessed at \$1010.00. Notice was given of appeal by def-

Cochran vs. Dodds-continued. Ezell vs. Hubbs-dismissed.

Ward vs. Bell-Plea in abatement

Court adjourned Tuesday for the

In an article appearing in last service for which he has the thanks of East and South Texas that are work with Presbyterian Church" the

"We found on the ground 33. mem-When the good ship Pecos was population while in those counties of bers, and added 30 to this number

In this week's paper will be found ings" for an authority for the name. did not mention this subject while This last figure should have read advertisement claiming that "90 They failed to find it as the cognomen enumerating , the many things that "21 are on the grounds now." The Ther cent of the titles in Reeves, Lov- is only to be found in the encyclo- had come to West Texas? That typewritten copy was 22 but the last and other adjoining counties are pedias of the West Texas libraries speech he made at Corpus Christi figure was marked over with the figure 1 which was mistaken by the linotype operator for a cross-out.

> Mrs. S. A. Shellenberger visited friends in Pecos last week.

C. C. Whipp and wife were in from Balmorhea Tuesday evening to take in the show.

Dr. W. B. Lynd left today, Friday, A large number of Toyahites were

over Tuesday night to see the famous picture "Way Down East." C. C. Bpyd, the efficient cashier of

the Toyah Valley Bank, at Balmorhea was attending court the forepart of Miss John Gilliland of Ranger,

came in Wednesday and spent a few hours between trains visiting with her sister, Mrs. Jas. H. Walker. E. L. Collings returned this after-

noon from a business trip to El Paso.

The Enterprise would advise any- pers, he gets such information as the then has been spent in El Paso in visit at Texarkana and other points

sound like common sense to the for building new schools; Dalhart spare themselves nor their money in week in Weatherford and Dallas as \$125,000; Stephenville, \$100,000; an effort to alleviate her suffering. delegates to the Firemen's conven-

Max Krauskopf will leave Sunday Crest sanitarium in El Paso where of Pythias. He will visit the Orphans Does this list indicate that the peo- she met her pilot face to face with no Home at Weatherford and his father-

E. F. Eckman, who formerly The message announcing her death operated the Pecos Theatre, is in came as a shock to her parents and town from Midland. He is in the worse than usual, so the final call reports complaints of hard times from was sudden and hence not any of the the Midland people. His theatre

Arthur Hayes who is known by the ed and who contributed freely of his name of "Pecos" away from home earnings for her comforts went to El is a booster for the Pecos oil field. Paso and accompained the body home He is a thirty-second degree mason on the twelve o'clock train Monday also a shriner and has been a resident night. Furneral services were held of Reeves and Ward counties for

Garner, pastor of the church, im- yesterday morning from Los Angeles. mediately after which burial was They have come to stay until the made in Feirview cemetery in the Laura well comes in. Mrs. Tinally presence of her bereaved family and is busy today visiting her many large concourse of sorrowing friends and Mr. Tinally will devote his time to looking after the interest of the Sunshine Oil Co. Their offerings, mute testimony of the love daughter, who is in school in Los and esteem with which she was held. Angeles will arrive as soon as school

Edmund A. Braak assistant secretary & treasurer of the National Petroleum Developers is on the batchelor list having rented the residence of Mrs. Windom just north of Mr. Ritz residence. Braak surely must know the art of culinary as he is getting fatter and when asked how he is getting along he informs one that his "housekeeper and he enjoy batching." The editor thinks that advantages to be found in the city, her appearance and whoever the Braaks right bower will soon make lucky one is she certainly will have an ble I sistant.

> For leases or lands direct from owner, write W. W. Dean, Pecos,

> Colds Cause Grip and influenza LAXATIVE BROMO QUININE Tablets remove the cause. There is only one "Bromo Quinine." E. W. GROVE'S signature on box. 50c.

> Arthur E. Hayes office in First National Bank Building, will treat you right, come and see me. Corpectors any part of the country. Be sure and read his whole page ad in

can buy and improved farm ma- FOR Irrigated farm, ranch, oi leases chinery will increase the production and live stock. Write or wire-H. F. and works off the capacity of every man. It would be Anthony, Peces, Texas, Licensed TITLE GUARANTEED

As a pioneer of this county, I good lands with perfect titles than probably any other dealer in this field .- Arthur E. Hayes. FOR SAME-Toyah Valley Sulphur Stock, 50 shares or less. Selling now at \$15.00 per share. Need the money, or 5 tracts and up, price for will take \$10.00 per share. Sulphur \$5.00 per acre up. Office in

For leases or lands direct owner, write W. W. Dean, Pa

Beginning Monday, May 9, we sell all trimmed hats at 20 per discount.-Miss Lillie Por

Arthur E. Hayes will sell , commercial lease on 21/2 acre tro production starts soon.—R. A. Tate, National Bank Building. Read whole page ad, on page 11, see 2, this issue.



NEW ARRIVAL

MEN'S AND WOMEN'S SHOES

PRICES THAT ARE RIGHT



A New Consignment of Ladies' Dresses of Minuette just unpacked at the nominal price of

\$12.00

New Blouses, New Waists and some exquisite numbers in Ladies Silk Hosiery.

WE WILL BE GLAD TO SHOW YOU

TOLIVER & NORWOOD More Goods For Less Money



J. W. Moore Real Estate & Oil Lease Co.

We have compiled a complete record showing the names and addresses of all the owners of land in Reeves County, Texas. We are prepared to furnish information as to owner and address on short notice. Our charges for such information will be given on request. Always give correct description of land in first letter.

J. W. Moore Real Estate & Oil Lease Co.

PECOS, TEXAS

THE ENTERPRISE

AND PECOS TIMES

VOLUME XL. NUMBER 38.

PECOS, TEXAS, FRIDAY, MAY 6, 1921.

\$2.00 PER YEAR, \$1.25 FOR SIX MONTHS:

BIG DEVELOPMENT CAMPAIGN KEEPS PECOS IN OIL LIMELIGHT

MANY COMPANIES SEEK MOTHER POOLS REVEALED BY OIL SEEPS wells and acreage was secured by the by Mr. Bell and many others, as being setting a cement bridge to shut off ing production. This well was to the water and inability to do this be-

of the Toyah Basin to the big pro-sweep back.

Shallow oil found northwest of Pecos county attracted oil men here seem to think the huge quantities of for the Tinnally No. 1, on section 20, his many stockholders and told them a decade ago, but the comparatively light production of these wells in the days when oil had not come into its own failed to make them sufficiently attractive to attract big capital and it remained for men of means and faith like Alfred Tinally, Ira J. Bell and C. R. Troxel to interest capital in this far western territory.

How well these men and their associates have succeeded is told by the fame of the Bell, Troxel and Laura wells.

These three were the first three standard rigs to be started in this territory. Their advent has been followed by scores of operations until now a large number of standard rigs dot the Pecos landscape and many smaller rigs are working as part of a development campaign that has no parallel outside the big producing

Where once the Bell pounded away on a lonely journey into the earth one can look in any direction and see derricks erecting their towering heads to the skies. Smoke is seen on the horizon in every direction from the Laura and the vicinity of the Troxel is dotted with smaller rigs and pumps, the latter lifting a shallow oil with a market price in Toyah of \$10

These pioneers, of which the Laura was first, have by their discoveries brought huge sums into the Pecos territory for the development of the expected large petroleum resources attention of Alfred Tinally was first of this territory. Despite the vicisitudes of the world dissarrangement of financial affairs during the past Sulphur mines in northern Culberson years, numerous Pecos operators and Reeves counties, Mr. Tinally saw have been able to keep their heads the possibilities of this country in the above the financial sea and have by line of oil development. After a perserverance, enduring faith and unexampled ability continued their try, he with Attorney John B. operations, brought additional opera- Howard, B. T. Biggs and other tors into the field, and now have their pioneers of the Pecos territory formworld is watching daily in the belief with the co-operation of Dr. Hugh this field, what the geologists have the first standard rig to pierce the United States."

Oil of exceptionally high quality eight miles north of Pecos. has been found in the Bell and the Troxel wells. The discovery in the latter well seems to be very similar to that found by the Dixieland Syndicate of the Bell interests a year ago. It is of a gravity estimated at between 30 and 40 percent, light yellow and green in color with apparently a parafine base. Both oils said to be gas pressure and an asphalt bed at such as to command a premium over below 1900 feet seems to indicate

the midcontinent crude. Grant Oil and the Toyah shallow oil have qualities that demand for it a price of \$10 a barrel. The former, drilled near the old Turney wells in Pecos county, are being pumped drilling in the vicinity while a considerable amount has been sold to eastern interests for chemical purposes, the main reason being understood to be to extract from it the chemical ingredient called Ichthyol, a rare drug. This product is also reported to exist in the Toyah oil, although the latter has been sold mostly as a lubricant.

Its qualities are such that by means of steaming process all the volatile products are evaporated and the remainder is a lubricating oil of exceptionally high quality. The low ce of refining, caused by the simple process, has made possible the exceptionally high price of the crude product, and its immediate appeal to the consuming trade has prevented the price from falling with that of the other oils in the general rearrangement of values on the new price

These discoveries, agreed by the great majority of geologists and operators, to be migratory oil, and the numerous oil seeps in the many windmill wells of the Pecos cattle Plains have all served to indicate to the oil man the presence in this territory of big pools of the fluid that rivals only the fountain of youth in its rejuvenating effects on the pocket

The Pecos territory as an oil coun- substances to disintregate into oil fall, and this company now has of his life, but demonstrating the pressure kept the cement so disturb- country, about a quarter mile north of try has been looked forward to by oil and to be trapped by the huge beds offices here and is co-operating with manner of man he was he used every ed that it would not settle properly. the old Texas well drilled in 1911 on men for years. Numerous oil seeps, of limes laid down by the seas when the Sunshine officials in the operaunrivaled structural conditions and in the different geological ages the tion of the Laura, and the Grogan lost production and after the funds the deepest in the field despite many formation at about 1800 feet which

river, both of the eastern and west- nearly 600 feet.

TOYAH-BELL NO. 2



SECTION 80, BLOCK 1, W. & N. W. DRILLING AT ABOUT 3,000 FEET IN A BLACK LIME FORMATION.

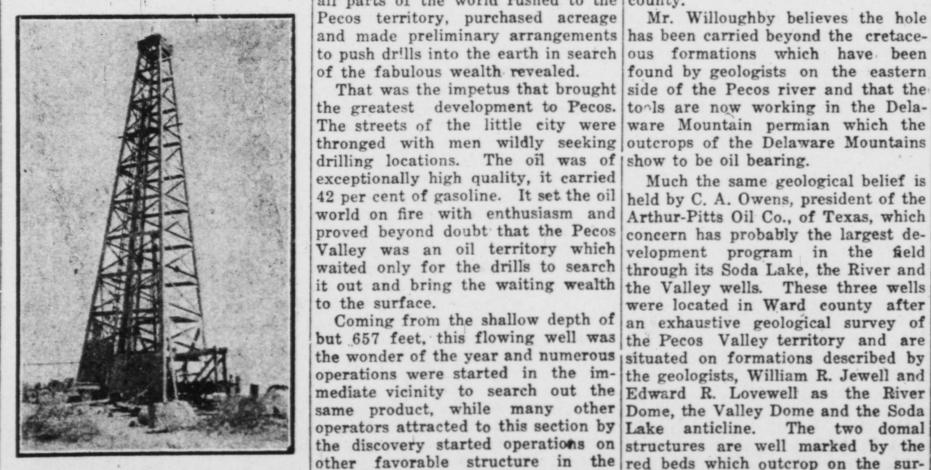
oil will have been trapped and are the earth and leaning below a huge accepted by many as the many oil lease it that its force may be added in oil countries acts as a catch basin been found in this well have proven. to that which makes the wheels of for the oil. commerce revolve.

It was to this territory that the attracted. While engaged in geological and engineering work at the thorough investigation of the counoperations in such shape that the oil ed the Sunshine Oil Corporation, and that additional discoveries will make H. Tucker, a geologist of note, locatpredicted, "The Tampico of the Pecos Valley, the Laura well, located on section 17, block 4, H. & G. N.

This company, by being first in the field, secured large amounts of selected acreage on some of which they made locations, and now have three wells under way. That these pioneers were justified in their judgement is testified to by the recent discoveries of the Laura well. A strong that this well was correctly located Of somewhat different grade the on structure, and the similarity of the discovery of the finds above the oil in the Tampico and in the California fields lead to the belief that dom in locating his operations was assure the well going to the 4.000 good drilling in the depths below soon demonstrated for in the latter feet depth. Should no free oil be would locate pools that would rival part of February 1920, news was found before that depth the use of steadily to provide a fuel for rigs those of the two producing territories flashed to the world that the "Bell nitro glycerin will be tried in an

This well has recently been placed few days latter, March 2, oil seeped some of the oil bearing substances in

LOS-PECOS SYNDICATE



ON N. W. 1/4, SECTION 20, BLOCK 2, H. & G. N. RY. REEVES COUNTY SUR-VEY. DOWN 880 FEET.

Operators differ as to the best in the hands of George D. Livingston, the field, in the face of adverse the east of the Soda Lake well and spots to drill. If they did not all an experienced contractor of the financial conditions, and many of other known geological features causwould want to drill on the same spot. Ranger district, and Mr. Livingston, them are now finding in their wells ed the belief that the red beds proper which the Pecos Valley is the base is planning to underream and carry is necessary to collect it is to push the tion. as been in times past a huge basin the 814 inch casing to a depth of hole on deeper.

feet.

pushed on other wells.

With an intimate knowledge of flow of "wet" gas and with every the Pecos country gained from prospect for eary production. several years spent in active irriga-| Endowed with the same determination work in this vicinity in the early tion as the other pioneers of the part of this century the world de- Pecos field, C. H. Willoughby has sucmand for more oil immediately fol-ceeded in pushing the Toyah Bell No. lowing the war directed the attention 2 to a point where it is the deepest of Mr. Bell to the oil possibilities of test in the field, and has resisted the which started a well on section 20, his well, and has determined to put block 2, H. & G. N., which was known the hole down to free oil or 4.000 as the Bell No. 1.

An irrigation canal which cut means to secure production. through the Bell property marked the This well originally started as location of this well as plain as the 2,000 foot test by the Toyah Bell Oil Survey, Loving County. The Deepest much the same manner as the roof of for an interest, at 1500 feet after Mr. TEST IN THE PECOS TERRITORY AND a house is built, and forming what is Willoughby had inspected the teran uplift of rocks caused by the his enthusiasm over the prospects.

depth to push the hole down to 4,000 the well and drown out the oil sand favorable oil and gas showing, a what is known as the Texas Company occurred shortly after the well was showing the operators were unable Sands, and has found what is been An interest in all of the Sunshine brought in. This accident, suspected to develop due to the necessity of lieved will develop into a good pay-Federal Service & Development Sys- the handiwork of men with an ax to the water and inability to do this be- This well was drilled on sections tems, Inc., of Minneapolis, Minn, last grind, made for Mr. Bell the battle cause it is reported that the gas 8, block 59, school lands Reeves the general geological resemblance waters were lowered and allowed to Nos. 1 and 2. The Grogan No. 1, is of his original company had been exlocated on section 15, block 2, H. & hausted he delved into his personal company has been forced to over- from the well but accidents prevented ducing Casper and Tampico Basins That the majority of them look for G. N., five miles northwest of the means, much of which had already come. Two long fishing jobs at the a full exploitation of the project, and also located along the base of the the greatest pools near the base of Bell, and is down about 500 feet. been invested in the syndicate and did River No. 1, finally made it neces- in those days of cheap oil coupled Rocky Mountains have been the land- the huge basin is indicated by the The No. 2, is located on section 44, his financial and physical best to sary to leave that hole at 1550 feet with litigation the showing was not marks that have attracted the eye of large number of operations which block C6, Reeves county, and for the undo the work of these unseen forces. and to start a second well nearby, believed sufficient to justify further follow the general course of the Pecos miles south of Pecos and is down Finally forced by the almost unsur- and this hole is now down to nearly expenditures at that time by the mountble difficulties created, he plac- the depth of the original well and Texas company. This decision was Toyah and at the Turney wells in ern banks. Here these operators Derricks have also been erected ed his plans on the table in front of making excellent progress. block C6, Reeves county and for the he wanted to go ahead. Their reply Victory on section 126, block 34. H. is now history reflected in the Bell & T. C. Ward county. The latter No. 1, which has since been pushed well has drilled some, but is now shut down to a depth of below 1700 feet down while operations are being and at the time this was written was working in a rock that gave off a

> this section. He and associates or-temptation to "shoot" the numerous ganized the Dixieland Syndicate, temping oil saturated formations in feet before attempting artificial

famed handwriting on the wall. Co., No. 2, of which L. M. White Here exposed in the banks of the was the treasurer and chief organizer canal were rocks sloping upwards and was turned over to Mr. Willand towards a common center in oughby, the Pecos National Oil Co., geologically known as an anticline- ritory in that vicinity and expressed buckling together of the surface of The proof of his good judgment is waiting for the hand of man to re-space like the attic of a house; which saturated showings that have since Mr. Willoughby has practically com-That Mr Bell has acted with wis-lpleted financial arrangements which

TRANS-PECOS OIL CO.

Section 206, Block 34, H. & T. C. Survey, Ward County. Photo Shows

CROWD WHEN WELL WAS SPUDDED IN. NOW DOWN NEARLY 800 FEET. THE

TRANS-PECOS WAS THE FIRST COMPANY IN THIS TERRITORY TO USE A GASOLINE

ENGINE WITH A STANDARD RIG. ITS EXAMPLE HAS BEEN FOLLOWED BY THE

well had come in." And it had. A effort to secure production from

over the top of the casing and bub-this well. It ocation is section 1,

bled over for days while oil men from block 80, W. & N. W. survey, Loving

Pecos territory, purchased acreage Mr. Willoughby believes the hole

and made preliminary arrangements has been carried beyond the cretace-

That was the impetus that brought side of the Pecos river and that the

the greatest development to Pecos. tools are now working in the Dela-

Coming from the shallow depth of an exhaustive geological survey of

same product, while many other Dome, the Valley Dome and the Soda

These operations have for the most the apex of the formation near which

part, since been carried on by men of points these two wells are located.

the same quailty of the pioneers of Permian rock in the escapments to

found by geologists on the eastern

were located in Ward county after

face sloping away on either side of

PINALDOME OIL COMPANY IN ITS LOVING COUNTY TEST.

all parts of the world rushed to the county.

of the fabulous wealth revealed.

Pecos territory.

TROXEL



S. E. ¼ Section 8, Block 59, School SURVEY, REEVES COUNTY. STANDING 600 FEET IN OIL AFTER SHOOTING WITH 250 QUARTS OF NITROGLYCERINE AT 1950 FEET.

Soda Lake and the River wells due find the most shallow production, and the showings in the Soda Lake have been distinctly favorable.

faith of the company's backers in the Pecos territory as a big oil field.

di tance under the surface the well promise of good paying productios. has been pushed to a depth somewhat below 800 feet and is reporteed part of the Toyah owners has preto have had excellent showings.

impetus by a number of Pecos people organized by E. L. Collings, G. C. that field are following different Parker, S. V. Biggs and others, and methods of operation in an effort towas later taken over by the interests discover the best means to handle of Mr. B. J. O'Reilly, the present the production that is known to untreasurer of the company and its field derlie that territory. manager. It was spudded in late last spring.

apart these two wells have caused on section 206, block 34, H. & T. C.

BLOCK 6, SECTION 6, BLOCK 2, H. &

forced to abandon one hole due to a been such as to cause the men who

taken during a period of retrench-Work has been concentrated on the ment on the part of the company, according to oil history, and the rapid development of other new Texas fields has prevented further trial for oil in this territory on the part of that company.

At the time of its completion this well was being managed by the firm of Parker & Hancock, experienced oil prospectors who took charge of the work on an agreement to share in ownership of the well, on completion. They have been assisted in managing the property by "Shorty" Munce of the firm of Munce & Wolf, contractors who are engaged on the Bell No. 1, and the Toyah Bell. Mr. Munce was a tooldresser on the Texas well at the time of its oil discovery, and was thoroughly familiar with the formations encountered in that well? and his knowledge of the former find? aused him to make a partnership arrangement for his time spent at his:

Surrounding this well are the numerous shallow oil properties on which, until recently, no concerted effort has been made to determine the production. Under the manager ment of Ivan C. Bell, the Clawson to the general belief on the part of Lubricating Co., which controls as the operators that these two would number of the shallow wells just south of the Troxel has been able to pump from one to three barrels a day from these wells with small power The present development in the plants, while the Penny Oil Co., three wells represents an expenditure otherwise known as the Warrington of several hundred thousand dollars, interests, have been able to secure and the determination of the comp- some production from a strip of shalany to complete their extensive dril- low oil territory to the east. Only ling program bespeaks much as to the recently L. R. Cox has discovered what is hearalded to be the best sand of the shallow territory at 303 feet Another Ward county project, the but up to the time this was written Malita well of the Trans-Pecos Oil had not received the pump with which Co., was the first outfit in the field to a thorough test of this well could be attempt to use a gasoline engine with made. The oil is reported to be a standard rig and after a long battle standing well up in the well and the with quicksands which lay but a short hole is reported to give considerable.

Lack of a concerted effort on the vented a thorough test of the shal-This project was given its first low territory being made and thus several concerns now operating in

A large number of these small wells have been pushed down to a This well is located on the west depth of from 90 to 200 feet where side of Soda Lake, a land-locked body oil has been found. This provent of water from which the Arthur-territory covers parts of section 8 Pitts well of that name derives its and 17, while similar oil has been designation. Situated but two miles found in several other sections in the general territory, but no production a great deal of interest to be center- has ever been accomplished. Water ed in that territory. Its location is troubles have been one of the bigreasons why this latter oil has not; C. R. Troxel is one of the pioneers been handled. Extreme care must of the Pecos country. Originally in- be taken with these shallow wells as a terested in shallow oil of the Toyah almost universally a water stratum; territory, he later turned his atten- is found just underneath the oil, and it is necessary to stop before going into this water.

The Ranger Hudson Oil Co., is3 among the latest operators to enter this field. This is composed primarily of Pecos interests, who operated in the Ranger territory, and they have taken over the properties of the Bell Reeves Oil Co., the officers of which concern left Pecos months ago throwing the management into the hand of local interests who put up the money necessary to carry down

Numerous showings have been had in this well which is on section 18block 2, H & G. N., and an excellent showing was had at 1429 feet where a strong gas, and oil sand and considerable oil was found. At the times of this discovery it was considered advisable to underream and put a. larger hole down to this production but after months of effort and much misfortune the sand was finally reached with the water in hand only to find that the water has apparently ruined the sand. The drill was started on downward and at the timethat this was written finding additional gas showings with excellent prospects of finding additional sands

Clarence R. Pope and William B. Flynn, the original promoters and officers are not now operating in this

TEXOILAND SYNDICATE

G. N. RY. SURVEY, REEVES COUNTY. DOWN ABOUT 900 FEET.

But they are all agreed on the gen- who is well known among Pecos peo- conditions which indicate that paying had been eroded away from the top tion to the bigger production expect- territory for various reasons. Howeral subject that the Toyah Basin, of ple through past business dealings, production is there and that all that of the ground at the Soda Lake loca- ed at greater depths, and after being ever, the excellent showings have The three wells were started dur- bad fishing job, a not uncommon had interested themselves in the prothe primeval seas and that into 2500 feet if necessary, and if oil is An accident to the Bell No. 1, ing the summer of 1920 and the Soda plight of a wildcatter, he has suc- ject to endeavor to carry it through

present status at considerable per- the bed of Dry Lake, on section 11, ingly well defined structure of the territory and these interests are now gress has been made, the red beds being found just under the surface, block 70, school land. Mike Cremi- original limestone, sloping westward. drilling a well on section 12, block being found just under the surface, or school land. Mike Cremi-

Two other active wells in the Bell of field operations. the Texoiland Syndicate.

The Los-Pecos Syndicate well No. The Los-Pecos Syndicate well No. The low hills which flank the low hills which hills whi

This syndicate was organized by a black color from a distance. Edwin F. Smith, Arch W. Bell and T. M. Dolan. Mr. Edwin F. Smith was a business partner with Ira J. Bell for twenty years. Arch W. Bell is a brother of Ira J. Bell and had charge of the drilling of Bell well No. 1 until after it was brought in on March 2, 1920; T. M. Dolan is a successful bunsiness man of Springfield, Illinois.

This syndicate expects to spend \$200,000 in the developing of this field. The syndicate own land and leases in three different locations in the field on which their geologists have made very favorable reports. They are conserving their finances in order to make their development fund drill as many wells as possible.

Their first well is now down 880 feet with a good showing of oil and gas. This hole up to date has cost less than \$12,000. This syndicate was the only one to try out a rotary rig. However, after successfully drilling through quicksand and water that was encountered by other drills and caused so much trouble, they changed to cable tools.

The Helen S. on section 29, block 2, has pushed its hole down to beof at least 1,000 feet. It is ap-hurting his horse's feet. In later parent that this will be accomplished years the prosperous farmers of the unless oil is encountered at a lesser Toyah Valley gazed on the Black depth. The property was financed by hills and wondered if they were put the Pecos Valley Oil syndicate with there for scenery or merely to hold headquarters in Chicago, the field the world together. But these men work being in charge of J. M. reckoned without nature. Nature Southard of Chicago. Longwell & Co., put everything in this old world for experienced drillers of California, are a purpose. the contractors on this well. This It was not till the "Oil Bee" lit in hole is but a little more than a Reeves county, after a very prosperquarter of a mile from the Bell No. 1. ous business at Ranger, that the An Armstrong rig with a standard mysteries of the Black hills unfolded

are men who have been interested in amined the structures, fossile and the development of the Pecos Valley seashells, lying in the vicinity of the territory for years, and their pro- Black hills and the El Paso-Saragosa perties are those they originally was located on section 221, block 13, secured for farming purposes, chang- H. & G. N. as a result. ing their attention to oil when the excellent showing of the Bell well proved that the Pecos Valley was an oil country.


land syndicate, one of the first or- grees east. This anticline has every ganizations to enter the Pecos field, appearance, from the fossils, shells has a hole more than 800 feet deep and general lay of the country, of considerable depth further. This east side of it has been eroded to can be pushed to completion with a southeast of the famous shallow company was organized by people in- such an extent that there are but minimum of delay. field manager of the company, was one of the four original organizers and is now in charge of operations in this field. The well is generally looked to, to thoroughly test the country on the west side of the Pecos river and east of the Bell well.

Another of the standard rigs is that of the Pecos Angeles, an organization of Pecos and Los Angeles men, who have drilled to about 600 feet on scrap section 62, block 2, H. & G. N. about three miles south of the Bell well. The Texas Oil Exchange operated by Sam Breen and S. V. Biggs are interested and are primarily responsible for the or-Eganization of this company and the test is generally regarded to be very favorably situated. Numerous gas blowouts in the near vicinity are accepted as indications of structure. F. M. Berry, an oil man with years of experience in many fields in the employ of big operating companies, is in charge of the field work.

Another project in which the Texas Oil Exchange is interested is the Guarantee Oil Co., a Los Angeles concern, which has started a well in | 600 FEEL

The low hills which flank the for some of the large companies.

EL PASO-SARAGOSA



SECTION 221, BLOCK 13, H. & G. N. SURVEY, REEVES COUNTY. DOWN 600

themselves. Geologists and oil men The organizers of this company from various parts of the country ex-

The Black Hills proper are on section 239, and from geological information, they seem to form the crest of a big anticline the flank of To the east of the Bell the Texoi- which extends to the north, a few de-

PECOS-ANGELES



SCRAP SECTION 68. BLOCK B. H. & G. N. Ry. Survey, Reeves County. Down

present status at considerable per- the bed of Dry Lake, on section 11, ingly-well defined structure of the territory and these interests are now gress has been made, the red beds dias of Los Angeles, is now in charge It is on this western slope that the 55, township 5. A good gas flow was and Mr. Stratton is very optimistic territory are the Los-Pecos Syndi- Guy A. Covey, formerly of Pecos, tion was made by Dr. Donald Mc- erties are now in charge of B. Ram- At the intersection of the three cate, the Helen S. of the Texas but now residing in Los Angeles, is Kenzie, soon after his return to this sey. Mr. Ramsey is also interested counties, Reeves, Culberson and Jeff Drilling & Development company and now in charge of the Los Angeles country from South America, where in the Toyah Bell.

W. Quarter section 20, block 2, H. & name of "Black Hills" many years Paso-Saragosa Oil Co., of Pecos. This company, which is strongly article was written. G. N. railway survey, Reeves coun- ago, because they have nothing on The company was organized under a backed by California interests, is drilty, one-half mile N. W. of Bell No. them but brush, rocks, coyotes and Declaration of Trust by men from ling three wells in the Pecos terjackrabbits. The brush gives them Saragosa and El Paso in 1919. ritory. The latest of this trio to After spending some time financing spud in is the Loving county well they spudded in the well June 15th, located on section 23, block C-26. 1920. Drilling progress has neces- This well was located after a sarily been slow due to a number of geological survey of several months anies of this country, such as bad on the part of Roy Morse and a obstacles familiar to operating compboiler water, hard formations, break- corps of assistants. His instructions downs, with supply houses and repair were to find the best possible place shop so far away. The well is now for a location, and he was started about 600 feet deep.

extending from 438 to 472 feet search work he selected section 23, This sand was very rich in oil and which section is the furtherest northgood oil men estimated that it would east of any of the available sections, make a good producer if the water and the rig has ben erected, there. could be shut off. The management, This rig is one of the strongest and after spending several weeks in a vain effort to shut off the 400 feet ever used in this country. of water, decided it could not be done The sills are of heavy redwood without cement and since this well imported from California, and extend is to be a deep test preferred to have from the derrick to the machine. a small well drill and test this sand. putting the entire operating unit on They have recently closed a contract the base. In addition to the excellent with Mr. John A. Lee of the Toyah materials, three houses have been Shallow Oil Co., who is now drilling built in addition to the cook's house about 800 feet of the big well.

The present plans of the management are to put in a new 60 horsepower boiler and use the old one as an auxiliary to be used only while cleaning out the other one, and to county. This well is located on seclay a two inch water line to a soft tion 209 Fall survey, about eight yond 800 feet in a few months of The early cowman didn't ride over water well about three miles east. miles north of Stockton and is down operation, and the well is under con- these hills except when he had to and Their plans contemplate having over 1300 feet. tract to set ten inch casing to a depth then he would "cuss" the rocks for everything in first class shape when

Saragosa well is located. The loca- found at about 250 feet. The prop- over the probable results.


out on the big Evans & Means ranch This well encountered an oil sand of 30,000 acres. After months of rehas some of the heaviest rig irons

and a bath house with running water. These buildings will house the workers. An electric light system has also been installed.

A similar unit is operating in Pecos

The third well is being drilled with

LAURA PIONEER OF PECOS FIELD



LOCATED ON SECTION 17, BLOCK 4, H. & G. N. SURVEY, DRILLED TO A DEPTH OF 2250 FEET BY SUNSHINE OIL CORPORATION AND FEDERAL SERVICE & DEVELOPMENT SYSTEMS, NOT INC.

to the discovery of oil. C. A. Wilson But the west side shows an exceed- drilling after this shallow oil on sec- ing sent down in search of the shal-

Toyah Shallow Oil Co., a Cali- is down about 500 feet. fornia organization has large acreage | Guy Goodwin, of the Goodwin Caliat work. One 9 miles south of of the Pecos Valley operations. Axtel rig has lately commenced dril- ment operations. The Owens in-The shallow sand, passed by the Development Syndicate, have two 438 feet is the main object of this the other known as the Owens No. 2. Toyah Shallow Oil Co. This well, on section 16, block 92. A short disto reach the sand within the next 40 Jones Syndicate well on section 24, necessary to an early and successful the Consolidated Sulphur Company, completion of the well being on the has erected a derrick and rigged up, ground. John A. Lee, a mining but have done little operation on secengineer of experience, is in charge tion 26, block 111, school lands. of this company's operation:

wells of the N. K. ranch 16 miles Estes ranch on section 25, block B-19. south of Pecos told by ranchmen of A heavy standard rig is being used of the Pecos country attracted for this work, and while work has Willets, California, interests to this not been pursued steadily some pro-

and are financed for drilling to a being near an ancient sea wall. The drilling is resumed so that the well a standard rig on section 1, just Grant wells on section 19, block 140. terested in the field by Mr. Bell prior few of the original rocks exposed. A syndicate of Pecos men are T. & St. L. survey. This well is betion 220 under the name of Monroe low Grant oil to be used as fuel for other operations of the company. It

in Reeves county and has two rigs fornia interests, is in direct charge

Toyah, where the Star rig has reach- Eastern Culberson county has also ed the depth of 300 feet. A strong come in for the considerable developling another well, as an offset to the terests now consolidated with local El Paso-Saragosa Oil Co., deep test. interests in the Culberson County Saragesa drill last Fall at a depth of wells, one on section 2, block 91, and known as "Toyah Two" is expected tance to the north is the Lewis days barring accidents to the ma- block 101. This well has found a Co. is well financed, all material drilled beyond. Further to the north

In eastern Ward county, E. I. Stories of oil bailed from the West Stratton has started operation on the

Davis, W. D. Waddington has the be one of the most interesting he had been doing geological work One of the strongest outfits drilling Tatum well, on which he expected tions of Texas from the standard operations at about 550 of the grandon operations at about 550 of the grandon operations. in this territory is the Pinal Dome to resume operations at about 550 of the geologist. Numerous surve

enumerated above, many projects are

HELEN S.




N. E. 1/4 SECTION 29, BLOCK 2, H. & G. N. SURVEY, REEVES COUNTY AND BE-ING DRILLED BY THE TEXAS DRILLING & DEVELOPMENT CO. DOWN 890 FEET.

n process of organization, or are temporarily delayed due to a number of reasons. The Jack Wells Company, which drilled to 1150 feet on section 30, block 2, H. & G. N., only to lose the hole because of a fishing job is understood to be in process of forecast that, as a result of the reorganization under the laws of the state of Missouri, and that it will reenter the local field prepared to un- to a much greater extent than dertake much bigger operations.

The Hawkeye Pecos company is now represented in Pecos by Wil- plains, and again in the extrem liam J. O'Mara, its field manager. western portion of Texas in the This company is a Chicago concern, region of the Pecos river! Wester which has drilled to 700 feet on Colorado, and Utah propably contain section 9, block 55, township 4, and oil. While the main Rocky Mountain Mr. O'Mara states that operations crest is characterized by conditions are to be resumed in the near future. too broken, up for the existence The derrick erected by this company much oil, possibilities exist for the was blown down during a recent development of further deposits storm, and is to be recrected in the the northeast of the Rockies near future.

In addition togethe foregoing a South Dakota." number of holes have been drilled to Dr. Day's predictions have com the contract depth, a majority of true as to the northern section of them to 1,000 feet, and are now Texas, regarding Montana idle waiting the result of further Wyoming, while it may also be no discoveries in the field, to be made by ed that oil development operation companies of stronger capitalization. are in progress in other regions These holes will be revived as soon as suggest in addition to the big can the hardier operators discover the paign being carried on in the Peca depth at which it will be necessary to river territory. go in order to get production.

TOYAH SHALLOW OIL CO.



No. 2, DRILLING ON SECTION 221. SHALLOW SAND FOUND BY ELPASO-SAR-AGOSA. STANDARD RIG SEEN IN BACK-

PECOS OIL FIELD

The Pecos country has proven various reasons, and practice In addition to the many operations without exception reference has b made to the oil possibilities.

The exposed oil bearing shales the mountains that line the wester edge of the Toyah Basin, the ma well defined structures in the con try and the general resemblance this territory to other oil bearing areas have elicited from practical every geological report a statem about as follows: "Drilling One tions in the Pecos Valley of Ters where structural conditions favorable is a legitimate expend ture of money." One of the most interesting of

these reports is that made by

David T. Day of the United St Geological survey which was deli ed in the form of lectures in the Po Graduate Department of the Unite States Naval Academy at Annapol in February 1913. The prediction tions regarding the Pecos country made in these lectures are interest ing, but have especial strength when it is shown how other prediction made at the same time have h proven true. In his lectures Dr. Da says, "No one can study a where oil is so widely scattered with out the suggestion that many other

oil fields remain to be developed the United States. There remain great opportunities for applying geological knowledge obtained by the study of these oil fields in other localities where similar conditi are known to exist. It is easy study oil fields will be developed; the near future in the State of Texas present, principally along the north ern border and near the Stake

Wyoming, Montana, and North an

General Recommendations ma = by other geologists who have e amined this territory are as follow

Dr. Hugh H. Tucker: I bel that the Pecos Valley will be one the greatest oil fields of the world C. A. Fisher, formerly in charge the field work, U. S. Geological si vey: "Well regulated deep drilling in carefully selected localities when structural conditions are known to favorable, for the purpose of pen trating the underlying limestone the Delaware formation is a legit mate expenditure of funds ampl justified by the conditions existing in the field."

William R. Jewell: "That the derlying formations are oil-bear where structural conditions are fa able is proven. We know underlying Permian Dela stone is bituminous an the next underlying. Hueco formation shoul tive here as it is in No Texas and the mid

A bigamist went int shop after serving tw Sing, and asked how

The butcher rep are as tender as a w The Bigamist-Giv-

El Paso-Saragosa Oil Co.

Capitalization \$200,000.00

Par Value \$1.00 Per Share

"THE BEST BET IN THE PECOS VALLEY"


Now drilling at six hundred feet, standard rig and tools, prepared to go thirty-five hundred feet, owning 8000 acres in Reeves County surrounding our well. We believe that this company offers the investor chances for enormous returns, such as will not again be soon presented.

We refer the public to any bank or business concern in Pecos. The time is not far distant when this valley will be like El Dorado. To the men only who have had the nerve to risk have the millions been given, and in proportion as we put in just so are we permitted to take out. To the ones willing to take a chance we offer an opportunity to come in with us on the ground floor. Don't delay-send your remittance for the number of shares you wish and certificate accompanied with full details of our company will be forwarded.

Would You Bet a Few Dollars On The Bottom End Of Our Bit?

We are just drilling a wild-cat well. Our one aim is to get oil. If we do not get it we will be broke. If we do we will most surely be rich for we have the deepest test in this field, 2,950 feet deep and it has only cost us \$25,000.00. We placed every dollar on the bottom end of the bit. The bit is in good condition but money is needed. We refer you to any bank or business house in Pecos, Texas, or The National Petroleum Developers, Pecos, Texas. All we have to offer is a SQUARE DEAL and a quick chance for a BIG RETURN in the deepest well in this district. Write-

C. H. WILLOUGHBY PECOS, TEXAS



WE TAKE PLEASURE IN SHOWING PROS-PECTORS ANY OF THE WELLS.

Wild-cat oil prospects are as I term them, a game of chance. But in the Pecos Oil Field you have more chances for your money than any other field we know of.


SPECIAL

For Immediate Sale I have an option on 200 acres under irrigation system with paid up water rights. Would make deal and take half cash and balance in good trade or car and priced at \$16.00 per acre for immediate sale or would sell 100 acres, for cash only, at same price. This is a bargain and will not last long. For other information wire me at my office in The First National Bank Building.

Also have a few bargains close to all deep wells and where development is most sure of production.

ALSO HANDLE CITY PROPERTY

Notary Public in Office



IRRIGATED FARM

ARTHUR E. HAYES

THE PECOS OIL MAN PECOS, TEXAS

Lands, Top and Bottom Commercial Oil Leases

Any Size Tracts—Two and One-half Acres up to Ten Thousand Acres. Prices Based Upon Location as to Well. There Are Several Wells We Are Expecting To Come In At Any Time.



ARTHUR E. HAYES

THE PECOS OIL MAN

Office In The First National Bank Building Office Hours From 8:00 to 5:00 Office Phone 44

Correspondence Solicited and Given Special Attention

Also Special Attention Given to Purchasers of Small-Tracts


STATE OF TEXAS,

COUNTY OF REEVES Before me, E. L. Collings, a Notary Public in and for the County of Reeves, and State of Texas, on this day personally appeared Arthur E. Hayes, known to me to be the person whose name is subscribed to the foregoing instrument as attached and acknowledged to me that he executed the same for the purposes and consideration therein expressed.

Given under my hand and seal of office on this the 2nd day of May, A. D., 1921.

> E. L. COLLINGS, Notary Public in and for Reeves County, Texas.

In Case I am Out or Away Miss Annilieze Massie Will Be In Charge of Office




HAVE PLENTY CARS AT ALL TIMES TO SHOW PROSPECTORS ANY PART OF THE OIL FIELD.

Some people wonder how a man can know an oil field which covers such a large area of country. But in this case I have lived off and on in this field and on the Pecos river for many years and knew all waterings, springs, windmills and ranches before we ever dreamed of this country being pronounced by geologists as being the coming oil field of the United States.

As it has surface showings of oil and gas, and from the oil in different wells, I feel certain from these showings that we are sure of one of the greatest oil fields in the world.

In my judgment now is the best time to pick up small tracts near wells for as the bit goes down the price goes up.

See me as I can sell you as cheap leases and lands as any man in the field.



IRRIGATION CANAL

SUNSHINE OIL CORPORATION

Capital Stock \$300,000.00

Incorporated Under the Laws of State of Texas, April 17, 1918

Pioneers of the Pecos Valley

Originally Owners Of 150,000 Acres Of Leases

SIX WELLS

Information of the Field and Our Properties Furnished
Promptly Upon Request

HEAD OFFICE, PECOS, TEXAS

ALFRED TINALLY

President and General Manager.

FEDERAL SERVICE SYSTEMS

NOT INCORPORATED

Organized February 10, 1921 State of Minnesota As a Common Law Trust

TRUSTEES

A. W. Beisang, W. C. Hellar, F. M. Rutten, J. Van Clark, Henry Deutsch

Operating in Reeves, Ward, Loving, Glasscock, and Caldwell Counties, On Properties Of The

Sunshine Oil Corporation of Texas

MAIN OFFICE MINNEAPOLIS, MINN.
215 Metropolitan Bank Building

FIELD OPERATING OFFICE, PECOS, TEXAS

J. VAN CLARK
GENERAL FIELD MANAGER

WHY TROXEL WELL IS BEING DELAYED

and submitted to a test as to the possible production, up to this time.

The reason for the delay, as set forth by members of the Parker-Hancock syndicate, which drilled the well and had it shot, are chiefly attributable to the neccessity of having titles to the lands which are to be turned over to the drilling contractors carefully examined and passed upon in order that there may be no flaws found when the time comes either to drill more wells on them themselves or sell them to other developers.

So far as the casing is concerned, that can be had at any moment, thanks to Messrs. Tinally, Clark and others of the Sunshine and Federal companies. But the casing must be hauled and installed and the well cleaned out and the pumps and storage tanks on the ground and in place before the well can be given the test which the public will demand and which the owners of the well will insist upon.

Some of the impatient ones insist that the well can be cleaned out and an adequate knowledge of what it will yield in the way of oil, secured without waiting fo the running of the casing. Messrs. Parker and Hancock and others interested in the well agree that the tools might be run in the hole and the "bridge" caused by the shot removed, with the well in its present uncased condition but they, also, are mndful that a piece of rock from the shattered wall of the 962 feet of open hole, might catch a bit or bailer and result in a disastrous "fishing" job, and they also realize that to have a story go out at this stage of the game that the Troxel well is delayed by lost tools or bailers would be regarded by the public as a bit of "bunk" and would result in great damage to the Troxel people and to the entire field.

"We could take a chance on cleaning out the well as it stands," said G. H. Hancock, "but it would be a long chance and we will not take it. If we can case the well before clean- our casing and begin cleaning out | "We are just as anxious as anyone ing it we will not run the risk of a the well. long and costly "fishing" job. We prefer for our own sakes as well as a small bailer made of very thin we are not going to become impatient Don't waste your time in longing for the good of the public, which is material which could easily be drilled to the point of taking any action For bright, impossible things; looking with great interest to the well out if it should be caught by a falling which might damage the well and Don't sit supinely yearning as proof of the field, to endure the rock. We have bailed a number of make further and more costly delay. For the swiftness of angels' wings

700 feet of oil standing in the hole since the well was shot. The oil has We will not hazard a guess as to what But brighten some bit of darkness over the "bridge" which is in the been tested by a number of disin- it will do when the pumps are in- By shining just where you are.

to be shown. It must be apparent to cent by volume. Other samples have have studied the gas pressure, say Though the Troxel well was shot any reasonable person, however, that been sent away for test by various they feel sure that when the "bridge" late in the afternoon of Tuesday, we should not be compelled to stand parties but no reports have as yet is removed and the well swabbed, the April 19, it has not been completed the expense of keeping up steam at been received; probably for the oil will flow by heads at least,"-

all hours until we are ready to run reason that there has not been time. Toyah Basin News.

neighborhood of 200 feet in thick- terested men and shown to have a stalled but we have the opinions of a ness, and we are ready to steam up specific gravity of 35 degrees and a number of experienced oil men who the plant and run the boiler for any laboratory test made by . H. Ames, of are practically unanimous in saying responsible man or group of men wno the Owens well, showed the oil to that it will yield better than 200 barmay be "from Missouri" and desire have a gasoline content of 24 per rels per day and some of them, who

MAGNOLIA CO. MAKES **CLOSE INVESTIGATION**

Magnolia Oil Company, one of the strongest oil concerns operating in Texas, supposed to be a subsidiary of very naturally would not outline

commercial point of view. Parker & Hancock sent a crew

the well to fire the boilers and to give Mr. Tilden every assistance he migh demand. In fact the well and all it appurtenances were turned over J. L. Tilden, of the staff of the the representative of the Magnoli Company.

Mr. Tilden left for headquarters on the afternoon train. While advace the report he will make his people he said very frankly that what he had seen on both trips t the well convnced him that there wa plenty of oil in the Troxel well an that it was of very good quality. A to whether or not he expected that the Magnolia would drill offset well on its holdings n section 9, school land, block 59, immediately adjoin ing the Troxel location, he would not

"The members of the Parker-Han cock syndicate and Mr. Troxel, place ed at my disposal every convenience for making a complete examination of the well." said Mr. Tilden, "and took the fullest advantage of the opportunity afforded me.

"It must be remembered that with 900 feet or more of open hole in the well, and that filled with oil, we had to be very careful to do nothing which might result in a costly fishing job. We did not attempt to run tools or bailers except the small she iron bailer which has been used sind the well was shot. Even that cause a few small rocks to fall out of the walls of the hole as it was run my benefit, this morning.


"I had the hole measured and ma a note of the depth of the oil star ing (in it. I submitted the oil to number of simple tests which won give me a line on its value. I satisfied that the stories regard the well which have been given by the Parker-Hancock syndicate which have found their way in columns of the newspapers have b founded on fact and that pleased as it will every practical oil man terested in the Toyah field.

"What my people will do as a sult of my investigation I can nor can I give intimation of what recommendations will be. But, the is oil in the 'roxel well."

A HOBO'S LAMENT.

I said: Good man, can you help I'm a millionaire dead broke; But the poor old man was deaf an dumb,

I could tell by the way he spoke



J. VAN CLARK


GENERAL MANAGER FEDERAL SERVICE AND DEVELOPMENT SYSTEMS, INC., OF MINNEAPOLIS, MINN. ALSO PRESIDENT OF THE NATIONAL PETROLEUM DEVELOPERS.

delays incident to present conditions. barrels of oil from the hole which we The well will be cleaned and put on Don't spurn to be a rushlight "We know that there is more than have used, for the most part, for fuel the pump as fast as it can be done. Because you are not a star,

could be to have the well completed "Up to this time we have run only as we have everything at stake but

SHINE WHERE YOU ARE.

Standard Oil, arrived in Toyah Thursday afternoon, for his second visit to the Troxel well since it was shot and spent Friday making a The daily papers of A complete investigation, including carried the news that Abner Da measurements of the oil standing in had been assessed a penalty of 82 the casing, hydrometer tests to de- 000 for alienation of the affect termine the specific gravity of the of his son from the latter's wife. product of the well and other tests suit was brought by the wife calculated to determine the char- Abner Davis, Jr., Mrs. acteristics of the oil from every Eggleston Davis in a Chicago



THE TRANS-PECOS OIL COMPANY

OF PECOS, TEXAS

DRILLING ON SECTION 206. BLOCK 34. WARD COUNTY

B. J. O'REILLY SECY. AND TREAS. ORIENT HOTEL, PECOS, TEXAS

ODESSA CITIZENS BELIEVE THERE IS OIL IN CRANE AND ECTOR COUNT

In order that that territory may be lands, and is down several hundred feet. properly prospected they have organized a commercial Club whose main purpose is to aid prospective developers to get the facts on the geological situation in that vicinity and to help these prospectors to get acreage necessary for their work.

Situated just below the bend of the big Marathon Fold these counties are considered by many to be admirably located for oil. With the huge fold to the east and south these men believe that the bend will form a huge basin to catch the migratory oil shown by the numerous oil seeps exist- at 2800 feet, and east of the great num- ing geologist. ing in all parts of the Pecos Valley Country while huge dome and other structural conditions indicate to them that this oil may be gathered there in commercial quantities.

Ranchmen and business men have joined hands in this enterprise and all interests are represented on the officials' board of the organization and in the membership. The organization is headed by S. R. Mc-Kinney, while M. B. Knight is vice president, Henry Pegues is treasurer, and County Judge J. T. Cross is secretary. The directors are Messrs. E. V. Graham, L. E. Johnson, B. M. Hatfield, Dr. F. E. Gibbons, W. H. Rhodes, Elliott F. Cowan and Jax Cowden.

That others besides these business men and land owners believe in the location of oil there is indicated by two develop- ty for oil development of his knowledge. ment operations that are already under way in Crane County, and by another operation that is soon to start.

under the direction of B. M. Hatfield, a Marathon Fold and contiguous territory. hole on Section 20, Block 30, University

The Tex-O-Land Leasing Syndicate, backed by California capital is drilling on Section 10, Block 46, in the western part of Crane county. The American Fuel & Development Co. is planning to start operations in a short time in Section 9, Block 30, Mr. Hatfield who is a petroleum geologist is to be associated with the latter company

in a consulting capacity. in the vicinity of Pecos, and north of the 20, Block 30, on the eastern side of the producing Grant wells and the develop- crest of the dome. The log of this well ment campaign in Pecos county between which is an 18 inch hole is as follows: Fort Stockton and Crane county.

GEOLOGIST B. M. HATFIELD INTERESTED IN ECTOR COUNT'

With an intimate acquaintance of years B. M. Hatfield petroleum geologist, has selected a huge dome in Crane county as what he believes to be the best opportuni-

This dome, located on Blocks 30 and 31 of the University lands of Crane county, was selected by Mr. Hatfield after he had The Atlas Drilling Company is drilling spent months in exploration of the huge Situated in a bend of this huge fold

"BEWARE OF DECEPTION AND FRAUD"

FIRST before you invest in questionable and worthless Oil and Gas Leases and Fee Lands as 90 percent of the titles in Reeves, Loving and other adjoining counties are bad. Based on Abstractor's proof.

EDWARD SMITH

Is not only a reliable oil authority. But was one of the first men to cover completely-map and photograph all the development comprising the Pecos river oil structure from eastern New Mexico down to the Rio Grande. He was the first to contribute on special request (April 9, 1920) an article for the Fort Stockton (Tex.) Pioneer on the oil future-and which has since developed the Great Fort Stockton Oil Field.

RIGHT NOW

Lease and permit sharks are flooding the entire east with worthless oil and gas leases victimizing thousands of unsuspecting dupes in Pecos river territory. Don't get caught in the net of these sharks who hand out nothing more than worthless promises that "they will drill" as 90 percent of the hundreds of locations in Pecos river territory will never see a drill.

GRAFTERS KILLED THE PECOS FIELD IN 1920 -BUT-

THE PECOS RIVER OIL FIELD

Offers very wonderful opportunities-providing you know when, where and what you intend to buy-and what the price should be.

YOUR OPPORTUNITY

To make big legitimate profits on real investments can be had through the practical knowledge of the "Oil and Gas Division" of

EDWARD SMITH

Who with associated owners cover the choicest lands and leases embracing the

NORTH CENTRAL—GULF COASTAL—PECOS OIL FIELDS

WE CHARGE YOU NOTHING FOR HONEST OPINIONS AND REPORTS. We specialize in Texas Oil Lands and Leases, and only in and within the defined pools, areas and extensions thereto. Remember: Oil Fortunes only follow intelligent investments-and that success in the oil industry is not luck." Buy from us and get results. ALL TITLES GUARANTEED.

ADDRESS

EDWARD SMITH

Chief Operating Inspector, Statistical, Geological and Investigation Department ASSOCIATED OWNERS Flagstaff, Arizona.

to the fold that does the oil bearing districts on the eastern side. It is well defined by an escapement to the east of the dome, which shows the sloping rocks, accepted as proof of an uplift, while the domal structure is easily seen in perspective by the naked eye or by the camera.

This dome has a gradual rise of 180 feet in the center over the base, while numerous rock outcrops bear out the geological conclusions reached by a study of the surrounding formation.

It is on this formation that the Atlas Drilling Co., of which Mr. Hatfield is general manager, is drilling and on which These counties are situated southwest the American Fuel & Development Comof the McDowell well of the General Oil pany, a \$5,000,000 corporation is planning Company in which well some oil was found to drill, retaining Mr. Hatfield as consult-

ber of drilling operations being carried on The Atlas company is drilling on Section

Surface . Lime, medium hard Sand, dry . White Lime, hard Water sand, dry Lime and shells 96 to 107 Lime, white to gray hard....107 to 245 Gray Lime, hard245 to 260 Lime, gray blue, very hard....260 to 267

Mr. Hatfield, who is the pioneer oil dewith the geological structure of the West veloper of this section controls all of the Texas country and the Pecos Valley, oil rights to the two blocks, which territory is eight by twelve miles in dimensions. The property lies about 21 miles from Odessa and fifteen miles north of the

"Oil indicating phenoma throughout this general section such as sulphur, sulphuretted hydrogen, saline beds, gypsum and bituminous shales also dolomite, occur quite regularly." says Mr. Hatfield in his report on that section.

"All escarpmentisms are comparatively, level topped—the dip being only one and one-half to two degrees. The strike is approximately north 380 degrees E. The height is from 100 to 300 feet.

Commencing at the base of these escarpments and proceeding in a general westerly direction up the valley a very much folded country is encountered, showing sulphur in the low (or nearly low) places.

Dolomite and Gypsum also occur in these low areas and as well evidence of "blowouts" caused undoubtedly by underground sulphurous and sulphuric acid gas coming in contact with the limes; the resultant gases causing the "blowouts" just referred to in cases where there was a sufficient resistance of the top material.

All these conditions are recognized by the leading authorities as clearly indicating the presence of oil-as a matter of fact oil is now seeping in small quantities from the old sulphur drillings within these areas and at two other known points. which point the slope is south and south-These now established oil bearing formations strike directly across the Peccs River and under the domelike formation on Block 30 and 31.

It is therefore evident that an oil in these formations will still be retained in place as there is no cracking or faulting to 9. Block 30, Sections 4 and 9, at corner allow their escape.

The north escarpment lies a distance of 48, Block 31, 18 miles south from Odessa. At a distance In fact these two blocks constitute a of 8 miles south appear evidences of pronounced dome showing (under the capchemical changes in place through the rock) a very compact, fine grained, gray actions of sulphurous and sulphuric acids, colored shale, free from all cracks and which, coming in contact with lime, have faults and which unquestionably constitutes converted it into gpysum. These evidences an impervious covering for all underlying appear less and less as you near Blocks 30 oil, and forms a catchment basin for same."

Coming off the escarpement there exists an erosional valley, clearly defined by the escarpment and approximately fifty miles

About two miles after reaching the northeast corner of Block 30, there begins, running west along the north boundary line. Devil's Gap, and that's the Devil's a gradual rise, starting with an elevation Glen, and that's the Devil's Hole. of 2653 feet and rising continuously to Section 19, Block 31. From near the cen- own a lot of property around here. ter of Section 24, Block 31, there is a Pat-Yes, he's like all the rest of gradual rise to Section 24, Block 32, where the landlords, he lives in England .occurs the turmover or crest, and from Cartoons Magazine.

Members In Good Standing

ABSTRACTORS Pecos Abstract Company Reeves County Abstract Company

ATTORNEYS Clem Calhoun J. A. Drane John B. Howard W. W. Hubbard J. F. Ross

BANKERS Pecos Valley State Bank

CAFES Boston Cafe Kings Filling Station Mint Cafe

DENTIST Dr. C. J. Magee

DRUGGISTS City Pharmacy Pecos Drug Company

ELECTRICAL SUPPLIES M: W. Collie Pecos Power & Ice Co.

FARMERS AND RANCHMEN R. N. Couch W. D. Cowan & Sons Finley & Anderson Sol Mayer

GARAGES J. A. Hardy Johnson & Garrett Pace Motor Company Pecos Auto Company Pecos Vulcanizing Co. M. H. Pior

HOTELS

New Hotel Orient Hotel

JEWELERS Charles F. Manahan

LAUNDRIES F. W. Piehler

LUMBER Groves Lumber Company Pruett Lumber Company MEAT MARKETS

Oscar Buchholz W. C. Edmondson Ed Otto

PECOS

Where a Wealth of Natural Resources Await the Work of More Developers

OIL

The Greatest Development Campaign outside the old established fields.

SULPHUR

Production of this valuable article will be started this year after years of study and experiment.

IRRIGATION

35,000 acres now under cultivation in territory contiguous to Pecos. Work started on Sand Lake reservoir project, which will permit 30,000 additional acres to be put under cultiva-

SUNSHINE

Three Hundred Thirty Days of the year. A wonderful purifier and health giver. Pecos has an unsurpassed year around climate. Average temperature for 14 years 65.64 degrees. Average humidity for same period 54.45 percent.

Good Schools Electric Lights Fine Churches

A place where one can enjoy life.

For Detailed Information Write

Members In Good Standing

MERCHANTS Leader Cash Store (Groceries) R. E. Miller (Secondhand Goods) Pecos Dry Goods Co. Pecos Mercantile Co. (General Merchandise Wholesale and Retail) Tolliver & Norwood

(Dry Goods) I. J. Sims (Hardware)

H. C. Zimmer (Hardware) O. J. Green & Co.

OIL OPERATORS Ira J. Bell & Co. Trans-Pecos Oil Co.

PHTOGRAPHERS W. F. Howard

PHYSICIANS Dr. O. J. Bryan Dr. Jim Camp Dr. H. N. Lusk Dr. W. P. Meredith Dr. I. E. Smith

PRINTERS AND PUBLISHERS The Enterprise Moran & Hubbs RAILROADS

Pecos Valley Southern REAL ESTATE AND LEASES H. F. Anthony Mrs. D. A. Dodds W. W. Dean J. W. Moore

I. E. Smith Jack Woods

SULPHUR Toyah Valley Sulphur Co. TAILORS Hubbs & Palmer TELEPHONES Pecos & Northwestern

Telephone Co. TINNERS Max Krauskopf.

THEATRES Rialto Theatre GENERAL S. C. Vaughan

H. N. McKellar BAKERS Pecos Bakery Company

D. W. BOZEMAN, Vice-President

J. A. DRANE T. Y. CASEY

TOM McCLURE

DIRECTORS O. T. NORWOOD IRA J. BELL W. W. DEAN

J. G. LOVE, Treasurer.

From Section 7, Block 31, the slope runs | From 640 acres will lease for oil at west very gradually. There is drainage from the crest leading away in all direc-

Sulphur water is found only in Section of Sections 18 and 19, and Section 15 and

THE ABSENTEES

An Englishman, touring Ireland, hired a hack driver to show him around Ireland.

Pat (explaining)-That's the

Englishman-The devil seems to

DRILLING SECTION 1 MILE \$5.00 per acre. New developments in field void this price. Act Quick. C. H. C. ANDERSON,

910 W. Jefferson Ballas, Texas

FOR RENT-IDEAL BEACH HOME LOCATED IN THE HEART OF THE BAY DIS-TRICT. OCEAN FRONT, EXPOSED TO SUN AND SEA BREEZES ALL AROUND. THOROUGHLY MODERN, SIX ROOMS AND SUN PARLOR, NEWLY FURNISHED. \$600 FOR FOUR MONTHS. FOR RESERVATION WRITE A. JORDAN 12 SUNSET AVE., VENICE, CALIFORNIA.

BEN PALMER

ATTORNEY AT LAW AND

MAYOR OF PECOS

OFFICE ROOMS 5, 6 AND 7, FIRST NATIONAL BANK BUILDING

PECOS, TEXAS

I HAVE CONSIDERABLE ACREAGE IN THE PECOS OIL FIELDS BOTH LEASED LANDS AND LANDS WHICH I OWN WITH FEE SIMPLE TITLE. I AM NOT A LAND AGENT, I HANDLE NOTHING BUT MY OWN LANDS. HAVE NO AGENT, IF YOU WANT ANY LANDS IN FEE SIMPLE OR LEASE, WRITE ME DIRECT OR CALL IN PERSON.

GUARANTEE OIL CO.

NOW ACTIVELY DRILLING

Units, Leases, Royalties, Fee Titles On Best Structures For Correct Geological Information Bargain Prices, Write or Call on Us.

GUARANTEE OIL CO.

First National Bank Building

Pecos, Texas

THE TEXAS OIL EXCHANGE

ORGANIZERS OF DRILL SITES FOR TRANS-PECOS OIL COMPANY PECOS-ANGELES QIL COMPANY GUARANTEE OIL COMPANY, and others

WE ALSO HANDLE FEE TITLES, LEASES AND ROYALTIES

A Good Title and a Square Deal—Our Motto. If You Contemplate Buying or Drilling in the Pecos Field

WRITE US FOR INFORMATION

Rooms 1 to 7, First National Bank Building

Pecos, Texas

GEOLOGISTS AGREE THAT PECOS DRILLING JUSTIFIES EXPENSE

in saying that where structural con- northern Trans-Pecos country apditions are favorable that the ex- pears: penditure of money for oil drilling Originally all sedimentary rocks

in the Valley. This bituminous rock rivers have existed on the earth's they state is oil bearing, and that surface as far back as the record of where structural conditions are such sedimentary extends. This is more as to cause collections of oil, the big or less clear evidence of the presence

With this as a basis for their de- the past.

of the wealth of oil. A brief review of the geological deposits of peat.

The high ridges of the branches heat. of the Rocky Mountains which line It has been estimated that the yield a profitable supply. the Toyah Basin have undoubtedly, bituminous material present in the 4. The presence of a non-porous these geologists say, formed the upper 4,000 feet of the sedimentary cover on the oil or gas bearing horiedge of a huge bay which covered rocks in the western part of Texas zon to prevent the escape of the oil the Toyah Basin and which acted as is sufficient in quantity to cover the and gas to the surface. a basin to catch the floating animal ground with a layer at least one foot The following structures are favoror vegetable matter of the seas, in thickness. which were later laid down and the natural oil extracted by the processes

of nature. Geological maps show that geologically the Pecos country is one of the most shallow sections of Texas. Reeves county is overlaid with a thin layer of quaternary or washed down formations from the higher sands, and this is said to overlay a layer of Comanchean Cretaceous, the latter generally 1,500 feet thick except where eroded by structural uplifts. Under this cretaceous lies the permian age of rocks, generally characterized by a dolomite locally called the "Rustler dolomite," a crystalized limestone. Under that lies the Castile gypsum, a formation of white gypsum and shales.

This in turn is underlaid in the north part by the Capitan limestone, but this formation is said not to be general except in the extreme northern part of the territory, and under this formation and in its place in the southern section lies the Delaware limestone. It is in this formation that the first big production of the Pecos territory is expected.

These formations in their natural state are several thousand feet thick, but in the structural formation uplifts have thrown the underground formations much nearer the top of the ground. This is especially evident along the Pecos river where the partial decomposition of organic matpreditions will prove to be true.

In the "Review of the Geology of Texas," published by the Bureau of Economic Geology and Technology of or clayey calcereous marls or lime- low boring near Toyah may have sum and rock salts. the University of Texas, and written stone. by Dr. J. A. Udden, director of the

Geologists are practically a unit ing description of formations in the

operations is an expenditure of have no doubt contained more or money fully justified by conditions. less bituminous material from which Their conclusions are drawn from oil, gas, ammonia and sulphur comthe large amount of bituminous rock pound might be derived. In all ages exposed in the Mountains which line sedimentary rocks have been laid the western edge of the Toyah Basin, down in waters where animals and and by general structural conditions plants have lived. Seas, lakes and of living things in all such waters of

ductions, favorable points have been | Sand has usually been deposited at selected on the wide Pecos plains a comparatively rapid rate. For this being heavier than the oil or gas, has comes more sandy, toward the south where the exposed rock formations reason, and also for the reason that that there has been an uplift suffi- sand is laid down by strong currents cient to cause the collection of oil in than other sediments the original domes or anticlines, and many of bituminous content of organic mat- whenever porous strata run for any whitish gray limestone. The maxithese spots now have a drill pushing ter in sands and sandstones is re- length at a slant, oil and gaseous con- mum thickness is at least 2,200 feet. its way down into the earth in search latively small, except in places where plant we e flourishing and made

history of the Pecos Valley and the Clays and marls are deposited in Toyah Basin reveals that this sec- more quiet waters especially in the tion has been inundated several times, shallow border regions of the seas. and that with each inundation by the In such water, animal life and plant field. These are: water of the primeval seas many de- life usually flourish, and thus we find posits of vegetable and animal matter organic material to be more abundant have been made, and these deposits in these deposits. The same may be later held in by the sedimentary de- said of such deep sea deposit as oozes posits of lime. It is from similar de- or muds. Rocks formed from these posits that the majority of oil geol- nearly always contain a sufficient able for accumulation in sufficient of New Mexico, probably equivalent ogists believe the world gains its amount of organic material to be quantities to be profitable. easily detected when subjected to

Oil and gas are derived from the gas:

escape from the shale and to accumu- series. late 'n the more porous strata. If we also consider that most rocks and This formation is composed of an most sediments have at all times alternation of gray and bluish limebeen more or less saturated by water stone with white and brown sandunder hydrostatic pressure, it will be stone. Toward the north of the Delareadily understood that this water, ware Mountains the formation betended to drive the lighter bitumin- the limestone increases in amount. ous product upward. Oil will float In the Apache Mountains the formaon water. Thus it happens that tions consist entirely of massive tents are apt to accumulate in the The Delaware formation forms a upper part and at the highest point broad zone composing the Delaware, of such porous layers.

stood that there are four conditions part of the Wylie Mountains. Reessential for a productive oil or gas cent observation by C. L. Baker,


of bitiuminous rock yielding a source of the Texas line, the Delaware for the oil and gas.

3. Storage within reach of the drill in beds of sufficient porosity to

able for the accumulation of oil and covers a great part of the eastern

BELL NO. I AND BELL NO. 2.





No. 1 AT LEFT, S. W. 1/4 SECTION 20, BLOCK 2, H. & G. N. SURVEY. GAS IN THIS WELL WAS EXCEPTIONALLY STRONG EARLY THIS WEEK. THE DEPTH OF THE HOLE WAS 1745 FEET.

No. 2 is Located 300 Feet South of No. 1 and Has Drilled to 300 Feet. IT IS SHUT DOWN WHILE WORK IS BEING PUSHED ON NO. 1. BOTH WELLS OWNED BY DIXIELAND SYNDICATE.

Permian formation is exposed, while ter. The greater part probably ly, synclinal structure. drilling operations in some parts of comes from plants although when acthe adjoining territory have shown companied by notable amounts of that the uplands are covered with nitrogenous matter it is likely that only a thin layer of quaternary over they are formed at least partially mation where the uplifts have occur- sedimentary rocks and as a rule are the "sand" in some direction. ed depends on the extent of the up- found only in rocks of purely marine Terrance structure or local changes sive white limestone remarkably lift, but many geologists have pre- origin or in rocks deposited in a in the general dip of the rocks. of the oil and gas seems to have the vicinity of Toyah. originated in the beds of shale or clay The oil and gas found in the shal- sandstones, shales, limestones, gyp-

bureau, and his assistants, C. I. of absorbing the oil material as well Baker and Emil Bose, the following as being impervious to its passage,

Anticlinal structure and very rare-

Dome structure. Sealed faultes. Joint cracks.

Lenticular porous beds occuring in the Permian. The distance necessary from animal matter. Oil and gas ori- non-porous rocks—accumulations due to drill to reach the bituminous for- ginate in valuable quantities only in to thinning or change in texture of

dicted that the first big production river delta, or in the littoral deposit The Delaware Mountain formation fire thickness cannot be determined would be generally found between along the shore line of a sea. The of the Guadalupe permian of the but it is at least 1.700 feet. It is 1750 and 2250 feet and results dis- main reason for this is that organic Trans-Pecos, is also quite bituminous known only in the Guadalune Moun-

closed by a number of wells in this matter must be quickly sealed in in places on its outcrop and is prob- tains and extends into New Mexico. territory lead to the belief that these impervious matter so as to prevent ably the formation which has yielded To the east and north the Capitan its total decay or destruction. Most some shows of oil in deep boring in limestone changes into the Red heds

migrated from the underlying forma-Permian.

destruction during the time it is be- ly north-south direction through Culing formed. It is true that most of berson county from the Texas & the oil and gas is found in beds of Pacific railroad to the boundary of sand and porous limestone but it New Mexico. The Delaware Mounhas probably migrated into the more tains form the southern range, the porous beds at a later time than its Guadalupe Mountains the northern, formation. Furthermore it is neces, the latter extending far into New sary for it to lodge in a porous bed Mexico. The Permian which comin order to yield a valuable supply. poses both of these ranges as well as Owing to the natural underground the hill country to the east about as distillation which has been in pro- far as the boundary of Reeves coungres's continuously in the past it will ty, has been subdivided by. G. B. readily be understood that wherever Richardson into four different forstrata of sand or other porous rocks mations. Delaware Mountain formaalternated with bituminous shales or tion, Capitan limestone, Castile limestone the liquid and gaseous gypsum and Rustler formation. The contents produced will be apt to latter is the highest member of the

Delaware Mountain Formation the Apache Mountains, the lower part From the above it will be under- of the Guadalupe Mountains and shows that in the southern Guadalupe 1. The presence of a large body Mountains, at Bonespring, just south Mountain formation unconformably 2. Structural conditions favor- overlies the San Andreas limestone to the upper Hucco Pennsylvanian. The Delaware Mountain thence rapidly northward from Guadalupe Point and comes to an end before the New Mexico boundary is reached.

Cretaceous.

The cretaceous is perhaps the most important formation of Texas, on account of its wide distribution. It and Central Texas and is well represented in the west. Nearly everywhere it rests unconformably on older formation, expecially the Carboniferous (east and central Texas) and the Permian (west Texas).

In Texas the cretaceous has been subdivided into two great series. The comanchean cretaceous and the upper cretaceous. The greatest thickness of the two series is more than 5.000 feet, the comanchean sediments measuring some 500 feet and the upper cretaceous some 3.000/ feet. (Note only the comanchean cretaceous is shown on the geological mans in the Trans-Pecos region.)


The upper Pennsylvanian in the northern Trans-Pecos region north of the Kansas City. Mexico & Orient. and the Suthern Pacific railroad between Pecos and El Paso has been called the Hueco formation. The hueco limestone consist almost entirely of a gray, hard. thick-to-thin limestone which contains very little magnesia or none at all. At the base of this limestone. generally occur vellow to brown and purple sandstone and conglomerates, as well as some gray and vellowish shales. The entire formation is at least 5.000 feet thick. It is known in the Franklin Mountains immediately north of El Paso: in the Finlay and Heuco Mountains east of El Paso, in the Cornudas. Diablo and Baylor Mountains north and northwest of Van Horn. and in the Wylie Mountains southeast of that town. It is not known where the Hueco formation terminates towards the south. The upper part of the Hueco is probably permian.

Capitan Limestone. This formation is composed of mashomogeneous in appearence. The en. of the Pecos Valley, a series of red

This formation is in great part Clayey material has the property tion, particularily the Pennsylvanian. composed of a massive white, granular gypsum, but interbedded with it The Delaware and Guadalupe are the beds of gray and yellow limehistory of oil geology and the follow- thereby perventing it escape and Mountains extend in an approximate- stone and dolomite as well as thicker beds of the same rock and considerable masses of gray, red and green shales and marls. The thickness of this formation is not exactly known, but two deep wells near Rustler Springs show that it cannot be less than 1,000 feet. The castile gypsum forms a band about 15 miles broad west of the hills composed of the Rustler limestone; toward the north the castile gypsum is found, also east of the Rustler hills, so that the breadth of the zone increases to about 30 miles near the boundary of New Mexico. Some isolated exposures are found on the west side of the Delaware Mountains. As far as known the castile gypsum rests everywhere uncoformably on the Delaware formation. In Culberson county some shale in this formation in sulphur bearing.

Compact, fine textures. gray dolomitic limestone and dolomite generally quite heavily bedded compose this formation. At the base there is in most places a considerable mass of light pink or yeilowish brecciated limestone. In the northern part of the region some vellow sandstone alternating with limestone is developed below the brecciated limestone. The thickness of the Rustler formation has not been determined. but it must be at least several hunpears in a series of low hills extending from a point about 12 miles

north of Kent to the boundary of



READ IT ALL

1st. One who buys a cheap lease has a chance to win and win big; one who buys a high priced lease takes a high priced chance. The buyer of a cheap lease can not lose heavily because his investment is small; if he wins, he wins tremendously. There can be no argument about it—the big lease money is made in cheap leases, bought ahead of production.

2nd. This lease form is one of the most liberal ever offered the investing public, running five years from its date, without drilling requirement, 10 cents per acre annual rental, usual 1-8 royalty when production found, transferrable or assignable. The land belongs to the State University and the lease (or permit) is issued direct by the State Land Office. Dated October 31, 1919, all rentals paid to October 31, 1921.

3rd. The land consists of 16 sections, being Section 21, 22, 23, 24, 25, 26, 27, 28, 32, 33, 35, 36, 37, 38, 39 and 40, University Block 18, Ward County, Texas, 640 acres per section.

4th. No less than one whole section will be sold.

5th. The price is \$1.00 per acre, with liberal offer to brokers or agents purchasing one or more sections.

6th. All titles are perfect and evidence thereof will be furnished.

7th. The nearest keenly interesting drilling operation is the Soda Lake well of the Arthur-Pitts Co., Section 197, Block 34, H. & T. C. R. R. Co.

8th. With your order remit only 5 percent of the purchase price (\$32.00 per section). Upon receipt thereof, papers will be mailed your bank. banker or trust company. These papers will consist of original permit from State or certified copy thereof, map or maps, assignment in blank, or to you, as desired, and other necessary documents. These will be held by the bank subject to your order for 15 days. When you pay balance of purchase price within the 15 days, all papers will be delivered to you. Should you for any reason fail to make such payment, papers will be returned. The 5 percent remitted with order will be held as forfeit and will not be returned. No order will be filled under any circumstances unless accompanied by 5 percent of the purchase price.


9th. Elsewhere in this paper will be found ample information as to the probability of enormo development in the region of this acreage, prepare by other persons.

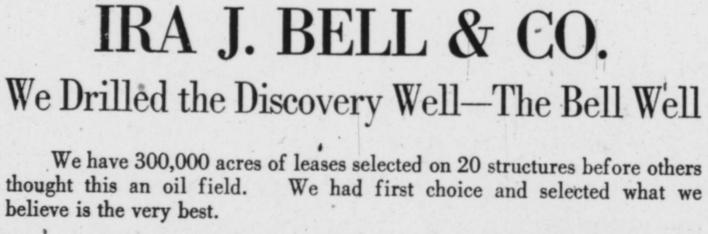
Start a syndicate today. Mail your order for a section now. Get the benefit of the broker's di count and make a real killing, quick and easy.

R. B. HUMPHREY

Suite 222-3 Slaughter Building

DALLAS, TEXAS





WE WANT DEVELOPMENT DEVELOPERS

Leases Furnished On Which To Organize Companies and Syndicates

WE PUT THE "PAY" IN PECOS

FOR SALE

FOR SALE—Oil & Gas lease of 60 acres near Allen, Okla., 60 acres near a. m. for Spanish speaking people of many friends, Saturday afternoon Henrietta, Okla., and 40 acres near Pecos. the Soda Lake well near Pecos, Texas. 570 acres in North Okla., if interested write.-C. A. Wantland, Chetopa, Kan.

FOR SALF-One team gentle work mules, 1200 lbs. Also well bred bull Males \$10.00 females \$5.00.-G W. Stancliff, Saragosa, Texas. 36-3t*

FOR SALE-Lots 5 and 6, block 40, West Park addition. Address Jesse James 804 West Houston Ave. 36-4t* Marshall, Texas.

FOR SALE-Store Building at Hoban. Inquire at Enterprise Office. Minutes.

IF you have Land for lease or Sale, list same with A. B. Clair, Orient 25-tf. Hotel, Pecos, Texas

PIANO FOR SALE-6 1-3 octaves Good condition; height 4 ft; width 2 ft; length 4 ft 6 inches. Cheap for cash. Enquire at Enterprise Office.

FOR SALE-Or exchange for farm. Three section ranch, one mile Judkins, Texas. Two story house, fenc- Prayer. ed, well and windmill. 100 acres in cultivation, red sandy soil, \$20,-00 per acre terms to suit purchaser .-J. T. Cross, Odessa, Texas.

FOR RENT

FOR RENT-Ons room house, furnished, good location. Inquire Mrs. D. A. Dodds, Pecos Hotel Build-

FOR RENT-A 3 room cottage in 174.

WANTED

OIL LEASES

Direct from the land owner. Crane, Ector and Winkler, Counties, 10 to 100 acres .- J. T. Cross, Odessa, their new pastor, Rev. Garner. 37-2t.

Arthur E. Hayes. Old timer in the Pecos Oil Field, and knows the field, and makes you a commercial lease or sell land top and bottom. Read his ad in section 2 page 11, this

OIL lease on 160 acres seven miles northwest of Pecos, \$3.00 per acre.-Eugene Lankford, Cisco, Texas.

A. L. Oliver-Painter & Paperhanger. Paint any color, \$3.50 per ganon. Wall paper at lowest prices-rhone

Beginning Monday, May 9, we will sell all trimmed hats at 20 per cent discount .- Miss Lillie Poe.

Buy lands and leases direct from 27-kev. Faust. Acts. 6, 1-8 and owner. Big map, 25 cent.-W. W. John 10, 16-Kaymond Norwood. Dean, Pecos Texas,

Arthur E. Hayes is an old-timer in this country, is one of the old time right. cow men who rode the ranges, and knows the watering as to springs, wells and Pecos river, as well as any REPORT OF THE METHman in the field. Read his ad on page 11, section 2, this issue.

Can you beat this, 5 acres commercial lease for \$25.00. See Arthur E. Hayes, office in First National Bank Building. Don't fail to read his whole page ad in section 2, page 11, of this issue.

CARD OF THANKS

We wish through the columns of The Enterprise, to extend to each and all of our friends our most sincere thanks for every act of kindness shown us and for every word of comfort spoken during our deep bereavement in the death of our beloved daughter and sister. We also thank those for the beautiful flowers contributed. We pray for Heavens choicest blessings to rest upon each one.-Mr. and Mrs. Frank Joplin and children.

FOR LEASE

ROM 640 TO 10,000 ACRES IN REEVES COUNTY

This land is all located in Blocks 58 and 59, Tsp. 8, in Southwest part of Reeves County, only about 5 miles from the deep test being put down near the Tatum ranch, South of Owen's deep test in Culberson county. Southeast and on same structure as Troxell well and Toyah shallow field, and west of El Paso-Saragosa deep test. Geologist have reported favorable on this land. Will give 5 year commercial lease, form 88 for \$1.00 per acre, only 20c per year. on from one to twenty sections.

BIGGEST BARGAIN IN THE WEST

Will sell, 2300 acres in fee, with all mineral rights. If interested write

THE CHURCHES

CATHOLIC CHURCH Mass celebrated every second and fourth Sundays as follows: 8:00 for and John Lilley were at home, at English speaking population and ten the residence of Mrs. Cole, to their

Rev. J. R. Campos.

DUBOIS SUNDAY SCHOOL. Sunday School is held every Sunday afternoon at 2:30 at the Dubois Lilly, Wylie Sue Cole, and Beatrice school house, up the river.

There are between forty and fifty in attendance each meeting. People tertaining the guests during the from Pecos are cordially invited infrom Pecos are cordially invited to meet with them when they can.

JUNIOR MISSIONARY SOCIETY Song, America.

32-tf. Missionary to an African. Acts.

VIII 26-31. Leader, Sue Hines. Memory verse.

Understandest thou what thou readest? And he said: "How can I, except some man should guide me." Colored children in Augusta, Janice-

Story-A boy from the streets, Alb-

METHODIST CHURCH May 8, 1921.

Sunday May 8th at eleven o'clock in the morning at the Methodist church Mother's Day will be observ- J. Rutledge, Mrs. Albert Sisk Mrs. ed by appropriate program.

The special music will consist of a ladies guartet and solos.

person attending this service in Mrs. T. Y. Casey, Mrs. M. W. Collie, West Park Edition. A good location. honor of mother. An automobile Mrs. E. L. Collings, Mrs. H. T. Col-Please correspond with-Mrs. Jeff will be furnished to take any mother lier, Mrs. A. J. Cooksey, Mrs. J. C. D. White, Portales, New Mex. Box to this service. Mother's Day should Cox, Mrs. W. W. Dean, Mrs. J. A. 34-tf. De considered second in importance Drane, Mrs. John Buck, Mrs. Lou only to Christmas and Easter. If a Duncan, Mrs. Wm. Carlick, Mrs. H. man never goes to church he certain- C. Glover. Mrs. Oram Green, Mrs. Oil Leases to pool on well between ly should go on Mother's Day. No Tom Harrison, Mrs. J. B. Heard, Pecos and Toyan, 20 cents per acre, human ever made a greater sacrafice Mrs. Dorthy Heard, Mrs. B. R. or will take land. If you have land for the well being of humanity than Stine, Mrs. J. E. Starley, Mrs. Walter to pool address .- Carr & Petsel at mother and she patterned her sacri- Sutherland, Mrs. David Tudor, Mrs. once, Toyah, Texas. We operate 2 fice after the greatest of sacrifices. S. C. Vaughan, Mrs. E. J. Weyer,

church in the evening. The con- Woods, Mrs. G. B. Finley, Mrs. gregation will worship at the Baptist Clem Calhoun, Mrs. J. G. Murry, church on account of the reception of Mrs. Brownlee, Mrs. Fred Piehler,

CHURCH OF CHRIST

Let us all do honor to our mothers a flower for all who attend. At the a special sermon for mothers.

The usual services in the evening. We extend you a cordial invitation. HOMER L. MAGEE.

EPWORTH LEAGUE Character and designation of

35-tf. church officers. Leader, Miss Poe.

1. Song.

2. Prayer. 3. Scripture reading, Romans 12, 1-8-Mrs. Waugh. Mathew 25, 14-

4. Our calling—Ida B. Hines. 5. Workers with him-Mrs. Boat-

6. Song.

Benediction. ODIST SUNDAY SCHOOL

Sunday May 1. Officers and teachers present Collection

EPISCOPAL CHURCH

There will be services at the Episcopal church Sunday evening at 8:30. A minister from Carlsbad will conduct the service.

MARRAGES

Max Krauskopf, J. P., joined the following couples in matrimony last


Balstin Contrerez to Ysidra Baisa. Sotario Castro to Jesus Ortey. License to marry was issued by

County Clerk Vaughan to John T. Keating to Mrs. Lydia Johnson. Arthur E. Hayes claims he has

the First National Bank Building

TOYAH SHALLOW OIL CO.

page 11 section 2.



No. 1, DRILLING ON SECTION 44, BLOCK CARES WELL SCIVE 56. TOWNSHIP 7, REEVES COUNTY.

SOCIAL EVENTS

ENTERTAINS AT FORTY-TWO Mesdames Wylie Cole, I. J. Sims from 2:30 o'clock until five. Sixteen tables were arranged for "42" to which the ruests found their way, from favors given them upon their arrival by the little Misses Elizabeth Sims. Misses Zara Sims and Annie Lou Cole also assisted in enafternoon. These young ladies are all students and graduates of the High School, and grammar grades of Pecos. The decoration features, baskets generously laden with honeysuckle and sweet peas, were very suggestive of spring as were the tally and score cards which bore hand painted spring flowers for ornamentation. At the close of the games, a two course luncheon was served. These ladies are charming hostesses and their guests will long retain pleasurable memories of this delightful occasion. The following ladies were present:

Mrs. Vernon Hicks, Mrs. John Hibdon, Mrs. John Howard, Mrs. W. A. Hudson, Mrs. M. S. Hudson, Mrs. J. W. Parker, Mrs. Lillian Butler, Mrs. Monroe Kerr, Mrs. Max Krauskopf, Mrs. L. W. Matthews, Mrs. Tom McClure, Mrs. J. W. Moore, Mrs. Ethel Reynolds, Mrs. H. C. Roberson, Mrs. John Camack, Mrs. Gid. Rowden, Mrs. W. W. Runnels, Mrs. P. Chas. Manhan, Mrs. L. W. Anderson, Mrs. Tena Adams, Mrs. Glenn Breen, Mrs. Walter Browning, Mrs. A carnation will be given to each W. H. Browning, Jr., Mrs. Jim Camp, 2t* in the saracifice of Jesus himself. Mrs. R. E. Williams, Mrs. A. E. Wil-There will be no services at the cox, Mrs. Roy Wilcox, Mrs. Harry Mrs. W. W. Ruhlen, Mrs. Pace, Mrs. FRED B. FAUST, Pastor, J. W. Jackson and Mrs. Fooshe.

SEVENTH GRADE PARTY

The winning side of the last half on Mother's Day. The Bible school year contest in the seventh grade will meet at ten. There will be spelling class was tendered a party special features n the program, and by the losers Friday evening of last morning preaching hour there will be lawn at the home of John Hibdon, class teacher, who was assisted by Luta and Emma Clyde Stewart.

Many interesting and delightful games were played with childhood enthusiasm which whetted their appetites for the ice cream in cones which was served and there was more than a sufficiency to appease each ones hunger.

A charming courtesy extended the Bridge Club was the luncheon given by Mrs. Ira J. Bell Thursday. Pink flowers were used in the reception rooms and baskets of pink peas formed center pieces for the tables. The same tints were further emphasized in the menu and con-

fections. At the conclusion of a dainty two course Iuncheon, five games of bridge were played, Mrs. W. W. Dean hold-

Mrs. Bell was assisted by Mrs. Donald Bell, Mrs. Mable Beauchamp, Mrs. Edith Cassaday and Mrs. Dorthy

Guests present were: Mesdames W. W. Dean, J. W. Moore, M. W. Collie, Monroe Kerr, J. E. Starley, Clay Slack, Donald Bell, E. L. Stratton, Walter Browning, Jim Cox, Harry Woods, E. J. Weyer, Mable Beauchamp, W. A. Hudson, Marion Hudson, Edith Cassaday, W. N. Sutherland, Arch Bell, Max Krauskopf, Hugh Roberson, John Howard, Dorothy Heard and Messrs. Donald

Mrs. P. J. Rutledge delightfully

week on the beautiful grass covered Jr. The party was under the supervision of Miss Leta Heard, the spelling Miss Alice Blanchard and Misses

BRIDGE CLUB

4 | ing high score.

Heard.

and Earl Bell.

entertained the children of the primary, the beginners and cradle roll department of the Methodist hauled more geologists over the Sunday school of which department field than any one man here. Read she is the superintendent, together his ad section 2, page 11. Office in with the mothers of the children, at her apartments of the Michigan 38-tf Thursday afternoon. She was assisted by the other teachers of the Arthur Hayes will sell two and department. Splendid talks to the one-half acres, well located for point were made by Mrg. H. N. \$15.00. Read his whole page ad on McKellar on "Religeous Education 39-tf. of the Little Child" and Mrs. Lewis Thomas on the "Educational value of play." Mrs. Rutledge presented plans for the organization of a Little Star" with Mrs. Lucy Mitchell schools. as accompanist on the piano. Delicious refreshments of lemonade and

flowers given as favors.

DRILLING REPORT

Corrected to May 5th, 1921.

The following drilling report was compiled and furnished The Enterprise by W. A. Bennett, and is accurate, according to best information, and will be of much interest to the public.

			,	and will be of inc			
Company	Well	County	Sec.	Township	Block D	epth	Remarks.
Arrowhead Oil Co.	1	Reeves	1 11	Public School	54	1000	Abandoned.
Alexander Oil Co.	1	Pecos		G. C. & S. F	1 -		Shut down.
Arthur-Pitts Co. Soda Lake		Ward	197	H. & T. C			Water trouble.
Arthur-Pitts Co. River	-2	Ward,	25	H. & T. C. :	33	930	Shut down.
Arthur-Pitts Co. Valley	3	Ward'	6	H. & T. C	33	1350	Drilling.
Atchinson Oil Co.	1	Pecos	36		131		Drilling.
Blockshure Oil Co	/	Pecos	24		26		New Hole.
Blockshure Oil Co.	1	Pecos	19		140		To resume drilling.
Bardman-Shannon Oil Co		Pecos	55		C-4	600	Drilling.
Beendum & Trees	17	Pecos	28	H. & G.	10		Will spud in soon.
Bell-Reeves	1	Reeves		H. & G. N		1429	Drill brige April 5.
Ben Andrews Oil Co.	1	Culberson		5		2800	Moving rig to new location.
Bethlehem-Texas Oil Synd	1	Pecos		H. & G. N		3185	Drilling, good showing.
Balmorhea-Racine Co.	1	Reeves		H. & G. N			Rig on ground.
Bozeman-Bryan	1	Reeves		4	54		Now shut down.
Bomer, Hale, Lamb & Findless	-	Pecos	1 3		0.		Drilling.
Bordun-Shannon Oil Co	4.17	Pecos	-		C-20		Drilling.
Bowret-Russell Devpt. Co		Pecos	30		4-20	0.0	To begin drilling soon.
Burns Company	13 3	Reeves		Public School	59	120	Drilling.
Clawsin Lubricating Co		Reeves		Tubile School	59	120	Oil, shallow well.
Clawsin Lubricating Co		Pecos	8	***************************************	59		Pumping 4 wells.
Cox, L. R., Davenport, Ia		Reeves		5	55		Erecting Rig to drill at once.
Crawford Oil Co	1	Reeves		Public School			Drilling.
Consolidated Sulphur Co	1	Culberson		Public School			Temporarily shut down.
Circle Oil Co	1	Pecos	20		***	20	Starting on new hole.
Cleveland-Texas Oil Co		Reeves	46	***************************************	53		Spudded in.
Citizens	- 1	Reeves		Scrap H. & G. N		1243	Shut down.
Detroit Oil Co	-	Reeves	102		10		Drilling.
Duquesne Oil Co	1	Culberson		4	56		Drilling.
Dixieland (Bell)	1	Reeves	20	H. & G. N.			Shut down.
Davis, Abner	3	Reeves		Public School			Sulphur water.
El Paso-Saragosa	1	Reeves		H. & G. N			Shut down temporarily.
El Paso-Saragosa	2	Reeves		H. & G. N	The same of the sa	000	Drill for best sand so far found.
Ellsworth, O. W.	. 4	Reeves			55	213	8 feet of oil sand, gassing.
Tatum		Reeves	12	Fall Survey	1	550	Drilling.
Ellsworth No. 2, Norma E		Reeves	55	5	55		Oil and gas.
Ellsworth & Reed		Reeves			55		Drilling.
Evans & Lewis		Pecos	50	H. & G. N.	10	220	Contracted deep test.
Fort Stockton Syndicate	1	Pecos		n. & G. N	46	1100	Shot, dry hole.
Grant Oil Co.	1	Pecos	10	T. & S. L			10-barrel, pumping.
Grant Oil Co.	4	Pecos		T. & S. L.			Pumping, 40 barrels.
Grant Oil Co	5-7	Pecos		T. & S. L.			10-barrel well.
Grant Oil Co.				T. & S. L			Oil near top of casing.
Grant Oil Co.	6-1	Pecos				100	Contracted for,
Grant Oil Co.	2-3	Pecos		T. & S. L		06	Estimated production 35 to 50 bbls.
Gulf Production Co	10	Pecos		T. & S. L		90	A number of wells to go down.
C. W. Gossert	,	Pecos		T. & P.			Rotary rig; shut down for water.
Goble & Fitch	1	Culberson		Public School	1	210	Drilling at last report.
Guarantee Oil Co.	1	Reeves		Public School	140		
Guarantee Oil Co.		Pecos	11		70		Came into oil same as Grant No. 10 Heavy gas pressure.
Homer Drilling Syndicate		Reeves			140		
Hawkeye-Pecos		Pecos		T. & S. L			Erecting standard rig.
Homer Drilling Syndicate	1	Reeves		T 0 C T			Erecting new derrick.
		Pecos		T. & S. L	140		To drill several wells.
Hatfield, B. M Humphrey-Davis		Crane	20		30		Drilling.
Jourdan Oil Co.		Pecos		D. 11: C.L. 1	10 58		Spudded in.
John A. Lee	1	Reeves	22	Public School			Oil pumps arrived.
Los Pecos Syndicate	433	Reeves	200	H. & G. N	2		Drilling.
Louisiana Oil Co.	1	Reeves		H. & G. N.	57		gassing.
Lubbock Oil Co.	1	Reeves		Public School	72	450	Drilling at last report. Drilling at last report.
Leonard Syndicate	1	Reeves		4	55	150	Drilling at last report.
Lewis-Jones Syndicate	1	Reeves		Public School	101		New hole.
La-Texas Syndicate	1	Culberson	19		55		Looking for 8 inch casing.
Maxo Syndicate		Reeves	12	University	23		Erecting standard rig.
Magnet Oil Co.	1	Pecos	16	University	72		Drilling.
Magnet Oil Co. (Tatum)	2	Reeves	16		59		Cave in; shut down.
Menzie Oil Co.	1	Culberson		Public School	C-1		Going deeper.
Menzie Oil Co.	1	Pecos		Public School	C-4		Shut down temporarily.
Martin Syndicate	2	Pecos		Public School	59		
Momenc Oil Co.	1	Reeves	10	D. 11:- C-L1	58		8 1-4 inch casing set.
Monroe Slack Oil Co.	1	Reeves		Public School	13	80	Drilling; oil showing.
Montezuma Oil Co.	1	Reeves	220	H. & G. N			To resume drilling soon.
New York Syndicate	1	Pecos		Fall Survey	101		Spud in soon.
Owens-Scoville Oil Co	1	Culberson	0	Public School	91	870	Rig on ground at last report. Drilling.
Owens-Scoville Oil Co.	1	Culberson		Public School			
Oregon-Texas Oil Co.	2	Culberson		Public School			Gassing.
Pecos Valley Oil Co.	1	Pecos	19		140		Erecting rig.
Pecos Valley Oil Co.	1 .	Pecos		H. & G. N	. 8	130	Repairing boiler.
Pinal-Dome Oil Co.	1	Pecos		H. & G. N	C	1400	Will start work at once. Underreaming.
Pinal-Dome Oil Co.	1	Pecos	200	Burleson Survey			Orderreaming. Driling.
Penny Oil Co.	2	Pecos	308	H. & G. N	59	100	New well begun.
Penny Oil Co.	2	Reeves	29		59		Bailing oil; pump coming.
Penny Oil Co.	3	Reeves	29		59		Bailing oil; pump coming.
Penny Oil Corporation	1	Reeves	29		59		To be started soon.
Parker & Hancock	4-10	Reeves		P. & S. L	57	. 450	Shut down temporarily
Parker-Hancock (Troxel)	1	Reeves :	8		59	1860	Shut down temporarily. 700 feet oil in hole.
Pecos-Angeles		Reeves			39		Waiting for tools.
Pecos Valley Syndicate	1	Reeves	00	Scrap H. & G. N	2		Drilling.
Pinal-Dome Oil Co.	1	Reeves	29		C 26		
Pope Petroleum Oil Co		Loving	23		C-26		Drilling. Setting machinery
Pope Prospecting Co		Pecos	18		B-140		Setting machinery. Drilling.
Republic Well		Pecos	18		D-140		Oil and Gas.
Riley-Texas Oil Co.	*	Pecos	105	Nolke Survey	1		Drilling.
Rial & Robbins	1	Pecos	202	Nolks Survey	13	0200	Clean for oil old water well.
Sunshine Oil Corporation—	1	Reeves	203	H. & G. N	13		clean for old old water well.
Laura			10	H. & G. N		2260	Waiting for tools
Grogan		Reeves	17	H & C N	4		Waiting for tools. Drilling.
Grogan	1	Reeves	15	H. & G. N H. & G. N	2		Drilling.
Tinally	2	Reeves	94	Public School	C-6		Rig up.
Leeman		Reeves	30		75		Shut down.
,Victory		Loving		H. & T. C.			Shut down.
Stratton Syndicate		Ward	15	Public School	B-19		Drilling.
Tex-O Land Leasing Synd	1	Ward	10	abite School		-04	Deep test 15 1-2 inch hole.
Toyah Shallow Oil Co		Crane	44		56	2800	Drilling.
Troy, B. W.	1	Reeves	40		20		Putting in heavy machine.
Trans-Pecos Oil Co	1	Pecos		H. & T. C.			Drilling.
Tucson-Arizona	1	Ward	32	Public School	94		Drilling.
Texas Top Oil Co	1	Culberson	11		2		Drilling.
Toyah-Bell	. 1	Pecos	4		55		Drilling; star rig.
Toyah-Bell	1	Reeves	80		1		Fishing job.
Toyah Valley Oil Co	2	Loving	2	1	57		Derrick errected.
Toyah Unit Co	1	Loving	40	1	58		Spudded in.
Toyah Unit Co	2	Reeves	40		58		Shut down; Mechanical troubles.
Toyah Lube Association	1	Reeves	8		59		Spudded in; shallow well.
Toyah Contract Oil Co		Reeves	25		72	400	Drilling.
Twin City Oil Co		Brewster	138		10	2000	Waiting for casing.
Toyah Valley Oil Co	2	Ward	5	Public School Lands	B-		Ready to spud in.
Tri-State Oil Co	1	Winkler	20		20		Drilling to be resumed.
Texoiland Well		Reeves	6		2		Drilling.
Toyah Basin Oil Company	1	Ward	2		C-20		Drilling.
Toyah Valley Oil Co.		Ward	25		B-19		Began Jan. 1, 1921.
Wilson Well No. 2		Brewster					Water trouble.
Wells, Jack	1	Reeves		H. & G. N	2		Drilling to be resumed.
Zwick & Step	1	Reeves	32		58		Drilling at last report.
The above list does not includ	Pro-	aball II		he Touch fall		i-	tual operation is al. D
field. I know of no oil field the	at at	the same stag	e of	development (20 months) that	had so	tual operation in the Pecos Valley many active operations, and the fact

field. I know of no oil field that at the same stage of development (20 months) that had so many active operations, and the fact that migratory or seepage oil has shown to a remarkable amount proves beyond question that the big pools are surely here, and it s certain that some of these operations will go into them when they get deep enough, which may be anywhere from 2500 to 4000 ft. Grant Oil Company, Pecos County, putting on power to pump 29 wells on one line.

SCHOOL TAX ELECTION On March 21st the Board of Trustees of Pecos Independent mothers club in the department, determine whether or not the school ling in redbeds. Mrs. Thomas to be leader of the district should annually levy and group in the eastern part of town collect an advalorem tax at a rate to a star machine on section 57, block and Mrs. McKellar those in the west- be determined, and not to exceed 10, H. & G. N. railway survey, yesterern part. Rev. Faust spoke on the one dollar on every one hundred day, for a number of sub-lessees of tions which, if brought to a satisvalue of the vacation Bible school dollars' valuation of taxable prop- the Evans-Lewis ease. which was received with hearty ac- erty in the district. The election cord. Beautiful solos were rendered was held last Saturday and resulted intermittent drilling is engaging the by Mrs. Lillian Butler and Mrs. H. in a vote of 67 for, and 16 against attention of the Pinal Dome Oil com-E. Collings. The children especial- the raised rate. The old rate was pany operators, with a standard rig ly enjoyed Mrs. Butler's rendition of limited to fifty cent on the one on the Devlin ranch, section 208, operating a National machine on sec-"The Big Brown Bear Says Woof." hundred dollars and was inadequate Burleson survey. The children sang "Twinkle Twinkle for propertly financing of our

FORT STOCKTON OIL DOPE

Fort Stockton Pioneer.

The Pinal Dome Oil company, en-School District considered an ap- gaged in drilling a shallow well on plication of James F. Ross and 113 the Devlin ranch, section 1, Burleson other for an election to be called to survey, is down about 110 feet, dril-

Dave Humphrey spudded in with

Buy lands and leases direct from ment, is making good progress with along in good shape with its drilling

company, with a location on section 20, block 140, T. & St. L. railway survey, is just returned from a conference with Denver, Colo., as,sociates and arrangements have been perfected for the resumption of dril-

Milton Cerst, president of the Home Drilling syndicate, is in Chicago this week, starting negotiafactory conclusion, will mean the in-Under-reaming, casing setting and auguration of drilling operations in sections 4 and 30, block 140, T. & St. L. railway survey.

The Polk Prospecting company, tion 18, block 140, T. & St. L. rail-The Texas-Top Oil company, which way survey, a quarter-mile south of is at work on the Baker-White ranch the shallow producer-the Grant Oil with a splendid standard rig equip- Corporation Wonder well-is going

Dean, Peces Texas,

1t. C. railway survey.

TEXAS MUST BUILD MILLS TO MANU-**FACTURE HER COTTON**

facturing Has Enriched Other Nations, Why Not Ours?

By D. E. Lyday, Commissioner of Markets and Warehouses.

Once again I wish to emphasize the absolute necessity of building be found. If this is done, in the cotton mills in Texas to manufacture at home the cotton we grow.

In season and out, year after year the Farmers Union has urged the building of cotton mills by Texas people, as the only sensible, effective and permanent solution of the ectton problem.

Before the world war, we were always told:

That the Southern cotton spinners labor of the Eastern Mills.

That the price of cotton goods was

as much money as during the war city, their profits still are far above the | Profiteering, the most reprehensible

encourage the venture.

of themselves act as a high protective Ranch. tariff favoring the home manu factured product, as against that of eastern and foreign mills, This protective tariff incident to the high two-way freights which goods of outside mills will have to pay, but none of which will attach to the home manufactured product, will shut out competition, enable the home manufacturer to add the amount of the freight to his goods and still meet his foreign competitor's prices. This protective tariff based on freight rates, will just as certainly give our home factories a monopoly of the home market and a rich advantage over eastern and foreign mills, as any "republican tariff" enacted by congress, ever gave the manufacturing "tariff barons" of the east, against whom we have inveighed so long.

There is not a single factor to be considered, which does not at this time give Texas a clear and decisive advantage. These are the reasons which are causing eastern mills to buy up some of our small plants year from the slender pockets of already established in Texas.

The recent organization of foreign trade financing corporations; the certanity that others will follow and the organization of trade corporations under the Webb-Pomerene Act, will for the first time enable southern factories and business men to enter for the past forty years." the markets of the world direct Heretofore financial conditions and lack of commercial machinery, have forced southern products, where exported at all, to pass through the hands of eastern dealers, who had the comes the day before yesterday. financial and commercial machinery! and who were established in our too much than to condemn too much.

The night is past, a new day is you have to cut your own ice. dawning, the rising sun of equal op- The world is unfinished; let's mold portunity is gliding village, town and it a bit. cotton fields of the south, with the rolden sunshine of a new and better day. There is nothing now to bind the south to the dead and decadent hast, unless it be the shackles of her own inertia, indifference and age of long ignorance of the practices, customs and requirements of forign trade. Let the south turn from her rainous system of producing and selling raw products. Let her confidently invest her wealth in factories. Let her merchants and business men.

HOUSEWORK IS BURDEN

oman's lot is a weary one at best. But backache and other distressing kidney ils life indeed becomes a burden. Doan's K dney Pills have made life brighter for thousands of women. Read what Mrs. J. H. Slepherd, Baird St., Midland, Tex., says: "Ouite a few years ago I had occasion to us. Doan's Kidney Pills. I had a great deal of trouble with my kidneys and back. At times my back would feel so sore and lame he least work would be a drudgery. I would have headaches and on stooping wir. I would get so dizzy, everything could turn black in front of me. I was ased a lot of inconvenience by the too equent action of my kidneys, and I was played out, with no ambition to do hing. I started taking Doan's Kidney and they cured me entirely. I haven't troubled since."

ce 60c, at all dealers. Don't simply or a kidney remedy-get Doan's Kid-Pills-the same that Mrs. Shepherd Foster-Milburn Co., Mfrs., Buffalo.

learn the ways, customs and wants of all other nations and turn their genius and energy into foreign commerce. Every consideration of business judgement, of common sense and enlightened patriotism, prompt us to take this course.

A great fleet of ships already provided by our government under Every Factor In Her Favor, Manu- war time emergencies, swing idly at their anchor chains. Let southern genius and southern capital, fill them with the finished manufactured products of southern labor and southern soil and send them to every port and every harbor, where a buyer can course of a few years our flag will float on every sea, and the richest commerce the world has ever known will pour into our laps the riches of every clime; our foreign commerce will become the wonder and admiraton of the world and peace and plenty will banish penury and want from our loved southland.

could not compete with the pauper WHY FARMERS ARE ORGANIZ-

The daily press recently carried so cheap, and the profits of the mills the story of a farmer who shipped a so small, that the difference in labor bunch of sheep to the market, and costs against the Southern Mills was after paying the freight and commission charges had left thirty-three! That sufficient capital at reason- cents per head. Leaving the stockable interest rates was not avaiable. yands he entered an uptown res-Now however, all this is changed taurant and there on the menu he eastern mills no longer have pauper saw mutton chops quoted at sixty labor. While just now money is cents apiece. Selling hides at 65 to scarce and rates high, it is evident 85 cents apiece and being charged that the return to normal conditions from \$8 to \$14 for a pair of shoes is will find the financial resources and an every-day happening in every interest rates in the South more rural district of the country. Other nearly equalized with the condition similar illustrations could be recited of the other sections than ever be- almost without end, but what is the fore. Cotton goods are 100 per cent use? Does anyone wonder that the higher than before the war. Cot- farmers of the country have either ton mills have made profits almost grimly determined to organize and beyond the dreams of avarice, and fight for justice or have turned their while they are not of course making backs to the farm and moved to the

average of other industries. Certain- of all crimes, is within the law. It ly the raw cotton is cheap enough to has so been deided by the courts. Therefore the only sensible thing to In addition to these charges, the do is for the producers to get into freight rates on land and sea; both on closer touch with the consumers, or the outbound cotton and the re- vice versa. Organize and cut out the turning manufactured goods, are now profiteers. Study your local market double and in some cases more than and arrange to curnly the demand. double, what we paid before the war. Buy only absoute necessities and are If we will build our own mills and long prices will come tumpling down manufacture our own goods, these to a figure somewhat in keeping with enormous rail and ocean rates will the cost of raw material.-Farm and

HARVARD STUDENTS HEAR ALLEN FLAY PAID LABOR MEN

Governor Allen of Kansas, speaking recently to the Harvard University Liberal Club from the same rostrum that Samuel Gompers, president of the American Federation of Labor, used a month ago, reiterated his charges that union labor leaders opposed the Kansas industrial relations court and the law behind it because they realized that if Government may provide industrial justice. "it will be no longer necessary for the working man to pay out of his pocket a lot of hardfaced, softhanded radicals who live off labor."

He said that "the business of 'Secretary of War' for labor has become a well paid profession." He quoted from a recent compilation to show that 150,000 paid secretaries of labor unions receive \$50,000,000 a laboring men," and added:

"President Gompers and his 150. 000 paid assistants realized that if Government may bring justice into industry there is no longer a market for the tin god that they have been selling to labor in the United States

EVERY DAY SAYINGS. Jump in! the water is fine!

This is the day-now is the time! The day after tomorrow soon be-It is surely much better to pardon

The Lord freezes the water but

Prices Had to Come



The American Dollar Will Buy One Hundred Cents Worth of Goods Today

YOUR BANK ACCOUNT

Is for your personal service. In good times or bad times, your money always talks.

A conservative Bank has at heart the best interest of its patrons. It is an Institution of Helpfulness.

Capital and Surplus \$100,000.00

THE

First National Bank

PECOS, TEXAS

Contest For All Pecos Scholars

A prize will be awarded for the best essay on "The Advantage of Electricity in Pecos." Essay not to exceed 300 words.

Contest open from May 1st to May 15th, 1921. Mail or bring essays to Pecos Power & Ice Co.'s office. Prize on exhibition at Pecos Power and Ice Co.'s office. Judges to be announced later.

PECOS POWER & ICE COMPANY

Use The Enterprise Classified Ads.

H. & G. N. RY. LANDS FOR SALE IN REEVES COUNTY

The surveys in these blocks are situated from 5 to 8 miles from Peces City, in the artesian belt . the Pecos River country and will be sold only in whole sections. Also, surveys No. 49 in block 6 and Nos. 9, 13 and 15 in block 7.

Also, surveys Nos. 1, 3, and 5, fronting on the Pecce River, in Reeves county, and Nos. 19 (a rive

J. G. LOVE of Pecos is agent for the sale of all these lands situated in Reeves County and applied tion should be made to him for the purchase of same. There is no local agent for the sale of the lands in Pecos County, and parties desiring to pureus any of same should apply to the undersigned.

EUGENE CARTLEDGE, Agent and Attorney in Fact.

A Joint Resolution of the Legislature of the regulations and limitations State of Texas amending Sections of the Con- law, provided the Legislati stitution of the State of Texas as follows; Sec- band and wife to remain tions 5 and 21 and 22 and 23 of Article 4, re- There is hereby levied lating to the compensation of executive officers: taxes heretofore permitties and Section 24, Article 3, relating to mileage and per diem of Members of the Legislature; of said

Be it resolved by the Legislature of the State of Section 1. Sections 5 and 21 and 22 and 23 of the Article 4, and Section 24 of Article 3 of the Con- soldiers serving in said stitution of the State of Texas shall be so amended,

Section 5. He shall at stated times, receive as ther that the impensation for his services an annual salary not con o exceed Eight Thousand (\$8,000.00) Dollars and of public cala no more, and shall have the use and occupation of he Governor's Mansion, fixtures and furniture. Section 21. There shall be a Secretary of State, of this State at an who shall be appointed by the Governor, by and with fourth Saturday in the advice and consent of the Senate, and who shall have printed or writ shall continue in office during the term of service amendment of the Governor. He shall authenticate the publi- the Constitution cation of the laws and keep a fair register of all aid to Confederate sold officials acts and proceedings of the Governor, and who have been a resident shall, when required, lay the same, and all papers. ary 1, 1919," and "Against minutes and vouchers relative thereto, before the 51 of Article 3. Legislature or either House thereof, and shall per- Legislature form such other duties as may be required of him and their wide by law. He shall receive for his services an annual salary of Five Thousand (\$5,000.00) Dollars, and the proclamation

Section 22. The Attorney General shall hold his laws of this office for two years and until his successor is (\$5,000.00) duly qualified. He shall represent the State in all necessary is herby appropriately suits and pleas in the Supreme Court of the State funds of this State not in which the State may be a party, and shall expenses of publication especially inquire into the charter rights of all private corporations, and, from time to time, in the (A True Copy) name of the State, take such action in the courte as First Issue Apr. 22-49 may be proper and necessary to prevent any private corporation from exercising any power, or demanding or collecting any species of taxes, toll, freight, or wharfage, not authorized by law, He shall, when ever sufficient cause exists, seek a judicial forfeiture of all such charters, unless othrwise expressly directed by law, and give legal advice in of the Constitution writing to the Governor or other executive officers, when requested by them, and perform such other for duties as may be required by law. He shall re- Prison System ceive for his services an annual salary not to vided for by the Is exceed Seven Thousand Five Hundred (\$7,500.00) Be it resolved

receive not to exceed Ten (\$10.00) Dollars per day may be called from time to time by the Governor, required by law, In addition to the compensation above provided for, the Members of each House shall be entitled of as may be necess to mileage in going to and returning from the of the funds in the seat of government which mileage shall be ten otherwise approp-cents per mile, the distance to be computed by publication and railways and water routes; and the Comp. (A True Copy) troller of the State shall prepare and preserve a 2. The Governor is hereby directed to an election to be held on the fourth Saturday in citizen of 1921, at which election these amendments submitted to the qualified electors of the publication required by the Constitution and laws of the State. Said election shall be held Be under and in accordance with the general election

shall have printed ord written hereon in plain Sections 5 and 21 and 22 and 23 of Article 4 of State of Texas, providing for compensation of ex-

Section 24 of Articles of the Constitution relating "Against the amendment to Section 24 of Article 3 of the Constiom of Mem. shall Those voters who favor such amendmnts shall erase by marking a line through the words "ainst the amendments to Section 5 and 21 and 22 and 23 of Article 4 of the Constitution of the State rase by marking a line through the words "for such tax reco the amendment to Sections 5 and 21 and 22 and 23 be made in of Article 4 of the Constitution of the State of Texas, providing for compensation of executive And the result of the election shall be published and declared according to the majority

of the votes cast in such election; and Those voters who favor such amendment reating to mileage and per diem of members of the Legislature shall erase by marking through the words Against the amendment to Section 24 of Article 3 shall be submi of the Constitution relating to mileage and per diem of the members of the Legislature of the State of Texas." Those who oppose such amendment relating to mileage and per diem of members, of the Legislature shall erase by marking through the words "for the amendment to Section 24 of Article tion 2 of Article 6 of the Constitution relating to mileage and per liem of the members of the Legislature of the State of Texas." And the result of the election shall, be published and declared according to the najority of the votes cast at such election. election herein provided for should be in favor named herein shall become effective and be the npensation thereafter to be received by the ofrials named therein on and after the first day January, 1923, and so remain until otherwise provided by law, and the compensation so allowed Treasury not otherwise appropriated Sec. 4. The sum of Five Thousand (\$5,000.00) Dollars or so much thereof as may be necessary is hereby appropriated out of any funds in the Treasury not otherwise appropriated for the purpose of paying the necessary expenses of the proclamation and publication of these amendments and the election to be held hereunder.

Secretary of State,

HOUSE JOINT RESOLUTION NO. 11

Proposing an amendment to Section 51 of Article 3 the Constitution of the State of Texas to proide that the Legislaure may grant pensions to Con federate soldiers, sailors and their widows, who have en citizens of Texas since prior to January 1 1910, providing that all soldiers, sailors and their sidows eligible under the provisions hereof shall be entitled to be placed upon the rolls and participate in the pension fund created hereunder; levying a tax of seven (.07) cents on the \$100.00 valuation property in this State for the payment of such pension, providing that the Legislature may reduce the rate of pension for such purpose, fixing a time for the election to be held on such amendment, and making an appropiation to pay the expenses thereof. Be it resolved by the Legislature of the State

Section 1. Section 51 of Article 3 of the Constitution of the State of Texas shall be amended so as to hereafter read as follows: Section 51. The Legislature shall have no power to make any grant or authorize the making of any grant of public money to any individual, association of individuals, municipal or other corporations whatsoever, provided, however, the Legislature may grant aid to indigent or disabled Confederate soldiers and sailors, who came to Texas prior to January 1, 1910, and to their widows, in indigent circumstances and who have been bona fide residents of this State since January 1, 1910, and who were married to such soldiers or sailors prior to January 1, 1910, and to indigent and disabled soldiers who under special laws of the State of Texas during the war between the states served in organization for the protection of the frontier against Indian raiders or Mexican maurauders and to indigent and disabled soldiers of the militia of the State of Texas who were in active service during the war between the states and to the widows of such soldiers who are in indigent circumstances and who were married to such soldiers prior to January 1, 1910, provided that the word "widow" in the preceding lines of this Section shall not apply to women born since the year 1861, and all soldiers and sailors and widows of soldiers and sailors eligible under the above conditions shall be entitled to be placed upon the pension rolls and passed by the Logislature, and also to grant aid for

the establishment and maintenace of a home for

said soldiers and sailers,



OIL LEASES IN THE PECOS FIELD

ESPECIALLY ATTRACTIVE ACREAGE WARD AND LOVING COUNTIES

E. L. STRATTON

PECOS. TEXAS

BUSINESS DIRECTORY BUSY WEEK FOR

CLEM CALHOUN ATTORNEY AT LAW SYNDICATE BUILDING PECOS, TEXAS

HUDSON & STARLEY OFFICE IN SYNDICATE BUILDING PECOS, TEXAS

W. W. HUBBARD LAWYER OFFICE IN SYNDICATE BUILDING PECOS, TEXAS

TAZEL M. JORGENSON LISTENOGRAPHER and TYPIST SYNDICATE BUILDING Phone 341

JOHN B. HOWARD LAWYER

PECOS, TEXAS

J. A. DRANE ATTORNEY AT LAW OFFICE OVER PECOS VALLEY STATE BANK PECOS, TEXAS

BEN PALMER ATTORNEY AT LAW OFFICE IN FIRST NATIONAL BANK BUILDING PECOS, TEXAS

JOHN F. GROGAN DRILLING CONTRACTOR

Phone 276

P. O. Box 547

JOHN HIBDON PRINTER AND STATIONER ENTERPRISE OFFICE PECOS, TEXAS

J. G. MURRAY FUNERAL DIRECTOR AND EMBALMER PECOS MERCANTILE COMPANY Phones: Day 18; Night 78

P. RICHBURG REAL ESTATE AND INSURANCE RENTALS A SPECIALTY

ROY I. BIGGS LAWYER PECOS, TEXAS Office upstairs across street from Postoffice

WILLIAM L. ROCKWELL Mem. Am. Soc. C. E. Mem Am. A. E. Reports Designs, Supervision Appraisal CONSULTING SUPERVISING ENGINEER Orient Hotel, Pecos, Texas

A. LEE MINING AND PETROLEUM ENGINEER REPORTS, ESTIMATES Superintending For Non-residents TOYAH, TEXAS

R. W. B. LYND OSTEOPATHIC PHYSICIAN Thomason Building Phone 55

To Stop a Cough Quick take HAYES' HEALING HONEY, a cough medicine which stops the cough by bealing the inflamed and irritated tissues. A box of GROVE'S O-PEN-TRATE SALVE for Chest Colds, Head Colds and Croup is enclosed with tevery bottle of HAYES' HEALING HONEY. The salve should be rubbed on the chest and throat of children suffering from a Cold or Croup. The healing effect of Hayes' Healing Honey inside the throat combined with the healing effect of Grove's O-Pen-Trate Salve through the pores of

the skin soon stops a cough. Both remedies are packed in one carton and the ost of the combined treatment is 35c.

HEALING HONEY.

robbed of about \$2,000.00 worth of turn trip in the car at their expense merchandise. The Reeves county and they got it. Mercantile Company and the store of F. A. Bessire were the establishments looted. Forty pairs of shoes and valuable silk were taken from the Bessire store. A miscelloneous assortment of silks and other valuable goods were taken from the Mercantile store. Sheriff Kiser of Pecos was notified and with deputy Jones of Toyah organized a posse and inaugurated a systematized search for the thieves and plunder. A cow boy rode up on what he thought was a tiger, but which proved to be a "Gee Jim, she t'ink dat I'm a wonbundle wrapped in spotted cloth. He der, and she knows her little lad threw rocks at it and thought it Could never mix wid nothin' dat moved. He notified a nearby resident and it was discovered the Lots er times I sits and t'inks how "tiger" was a part of the goods taken suspicion that the thieves were residents of Toyah and about dusk one arrest was made. Between then and My friends, be yours a life of toil or eleven thirty that night the sheriff had three Mexicans in custody. Two of these confessed and told where the balance of the loot was located. The parties all lived in Toyah and two of them confessed as to how they had gotten access to the store and implicated others. Sheriff Kiser informs the Enterprise that one of these Mexicans is a noted burglar who has been operating along the T. & P. for two years. Another has served time in the penitentiary and a third has been convicted of theft in Reeves county and served a jail sentence. Their names are: Manuel Hererra, Anseleno Chicon, Marcelra Alvarado and Tomas Chavrez. They are all held in jail at bonds, set at \$2500.00 each. In the search, sheriff Kiser picked up a man giving his name as Safeley at Toyah who was for the week ended April 9th. wanted at Van Horn for burglary. He was locked up in Pecos and subequently delivered to Sheriff

The quick action of the sheriff and his deputy and the cheerful and ef- responding week of 1919. The loadficient help of Toyah citizens in run- ing for the week of April 9th, also ning down these undesirable char- represents an increase over the preacters is to be commended. On the vious three weeks. During the first 28th sheriff Kiser received a telegram from Mr. Johnson at Kent stating there were three men there and they tried to trade a tire for all districts except the Central, gasoline. He wired they were Western and the Southwestern, althou suspicious characters. Later the the reports show a decrease as comsheriff received a wire from El Paso to watch for three men in a Paige car. Deputy sheriff Massey at Balmorhea was notified and he and Roy Van Deren located the men and car about ten miles northwest of Bal-They hailed the officers in the road and were answered by "hands up" the loading of grain and grain pro- alife lo ngbusiness? You can get inand the three soldiers lifted them high in the air. All three are thought to be deserters from the did not get a chance to use it.

Cummings who took him to Van

grant Newcomb, Richard Siegel and year, but was still about 34,000 cars our products. Write for information H. T. Hobb. These men are accused less than the total for the corby the El Paso authorities of having responding week of 1920. beaten Manuel Lucero, a service car The total car loading since driver and throwing him out of his January 1st, this year has been car near Ysleta, and then driving it 9,706,514 cars, as compared with off. The El Paso police think the 11,484,467 in 1920, and 9,869,739 trio are desparate characters and in 1919.

when Sheriff Kiser wired them he had the birds. Preparation were made to carry them to El Paso in legirons in addition to hand cuffs. They parted company with Lucero by a fusilade of bullets, but did not hit him. The On the night of April 27th two auto stand, to which the car belongstores at Toyah were broken into and ed, offered the alleged thieves a re-

> "THE FELLOW THAT YOUR MOTHER THINKS YOU ARE,"

While walking through a crowded downtown stre t the other day. heard a little urchin to his comrade turn and say: 'Say, Jimmie, let me tell youse, I'd

be happy as a clam If I only was de feller dat me mud-

der t'ink I am. wuz ugly, mean or bad.

nice t'would be, gee whiz, from Bessire's store. This led to a If a feller only was de feller dat his mudder t'inks he is."

> undiluted joy, You still can learn a lesson from this

> small, unlettered boy; Don't aim to be an earthly saint with your eyes fixed on a star; Just try to be the feller that your mother thinks you are. Author Unknown.

Prepraed For The Enterprise By The First National Bank In St. Louis,


"The Journal of Commerce," N. Y., reports that the compilation by the car service division of the American Railway Association shows a marked gain in railroad car loadings

The total for the week was 693,719 cars, an increase as compared with the previous week of 27,077 cars, altho it was 107,000 cars less than for the corresponding week of 1920 and 17,000 cars less than for the cortwo weeks of March there was a gain, but it was not maintained.

There was a gain in the loading as dressed in khaki, driving a Paige car compared with the previous week in pared with 1920 in all districts. Increases as compared with the previous week were shown in the loading of grain and grain products, live stock, coal, forest products and merchandise and miscellaneous

000 cars less than for the cor- ers if you own auto or team or can to be officers. One of them had a responding week of 1920. The load- get one; if you are under 50 and can gun cocked and ready for use but ing of merchandise and miscellaneous give bond with personal sureties. We freight, 449,493 cars, was greater back you with big selling helps, 52 They gave their names as: Ser- than that for any previous week this years in business, 20,000,000 users of

your grocer for Calumet Baking Powder and be sure that you get it-the Indian head on theorange label. Then forget about bake day failures. For you will never have any. Calumet always produces the sweet-est and most palatable foods. And now remember, you always use less than of most



There is no waste. If a recipe calls for one egg-two cups of flour—half a cup of milk — that's all you use. You never have to re-bake. Contains only such ingredients as have been officially approved by U. S. Food Authorities, is the product of the largest, most modern and sanitary Baking Powder Factories in existence.

Pound can of Calumet contains full 16 oz. Some baking powders come in 12 oz. instead of 16 oz. cans. Be sure you get a pound when you want it.

Recipe 4 cups sifted flour, 4 level teaspoons Calumet Baking Powder, 1 tablespoon sugar, 1 teaspoon salt, 2 eggs, 2 cups of sweet milk. Then mix in the regular

Calumet Columbia

Muffin

EFFICIENCY

The word efficiency is yet in its infancy. Only within the last few years has it been used to any extent. It was first applied when it was discovered that a particular workman could do a job, not only better than the average man, but could do it in less time with a greater degree of accuracy.

Skill, speed and accuracy are responsible for the coining of this word efficiency, and they are made possible through the employment of the latest types of machinery.

TWO WAYS OF DOING A THING

THE NEW WAY

A \$6,000 Linotype machine that casts new type for every job and advertisement.


Does the work of four men.

Equipped with 32 different

faces of type that can be changed on a minute's notice.

Also casts ornamental printing material, rule, border, etc.

Metal saw that cuts machine products into any design and measure.



THE OLD WAY

When printing was done by hand it required six times as much time as by machinery.

Type was laid in cases, became worn, the printing surface scratched; rules were bent, nicked and battered and in a few months the office could not possibly do firstclass work. Neither could they afford to buy new.

The Linotype has done away with this method.

REASONS FOR QUALITY PRINTING

THE two Linotype machines in THE ENTERPRISE office are capable of handling any work that falls to them in the shortest possible time-with no exceptions. The now Model 14 is one of the best equipped machines in the State—this is fact.

Without the machines we would have to employ four times as much labor, our floor space increased and additional rent; we could not give you new material with every job; our methods of production much slower, but everyone knows the difference between machine and hand work -it is a short story: Either the hand work costs you much more or the job is done in a haphazard way to meet the low price of the machine work.

THE ENTERPRISE has the only machines in the county and the best skilled workmen on the market.

MALE HELP WANTED

compared with 1920 was shown in unsafe? Is it permanent? You want to such a business selling more than The coal loading was about 44,- 137 Watkins Products direct to farm-

where you can get territory .- J. R. morhea without gasoline or water. freight combined, and an increase as Get busy. Keep busy. Is your job Watkins Co., Department 112, Win-

drilling contract; has been cut into 5-acre

tracts, which will be sold at \$50 each.

A NEWSPAPER FAMILY We have a copy of the Comanche, 38-5t* Okla., Reflex on our desk and notice the name of S. M. Leeman at the head as editor and manager. S. M. the son of Dr. J. A. Leeman of Pecos, who has two other sons in Section 4, Block B-20, one mile from the business. The appearance of the Reflex shows it to be an up-to-date country paper with a liberal percentage of support from home ad-

vertisers.



A pipe's a pal packed with P. A.!

Seven days out of every week you'll get real smoke joy and real smoke contentment-if you'll get close-up to a jimmy pipe! Buy one and know that for yourself! Packed with cool, delightful, fragrant Prince Albert, a pipe's the greatest treat, the happiest and most appetizing smokeslant you ever had handed out!

You can chum it with a pipe—and you will—once you know that Prince Albert is free from bite and parch! (Cut out by our exclusive patented process!) Why-every puff of P. A. makes you want two more; every puff hits the bullseye harder and truer than the last! You can't resist such delight!

And, you'll get the smokesurprise of your life when you roll up a cigarette with Prince Albert! Such enticing flavor you never did know! And, P. A. stays put because it's crimp cut-and it's a cinch to roll! You try it!

the national joy smoke

Prince Albert is sold in toppy red bags, tidy red tins, handsome pound and half pound tin humidors and in the pound crystal glass humidor with spange moistener



by R. J. Reynolds
Tobacco Co.
Winston-Salam,
N. C.

OVER 600 FEET OIL IN TROXEL WELL

Your Opportunity—

2 1-2 ACRE LOTS, well located, at \$100 each, IN FEE-YOU ABSOLUTELY OWN ALL OF IT. Terms: \$25.00 Cash, Balance, 30, 60, 90 days.

IT'S YOUR MOVE—SHOOT 5 Year Lease, 160 Acres, \$10 per Acre Want Drilling Contract On Close-in

Section, on Cottonwood Draw

R. C. WARN, PECOS, TEXAS

Toyah Valley Title Co.

PECOS, TEXAS

ABSTRACTORS OF TITLE IN REEVES AND LOVING COUNTIES

ABSTRACTS PREPARED WITH DISPATCH AND ACCURACY

OFFICE-First Door South of Western Union

The Enterprise Ads Work Wonders.

PERSONAL

Miss Leta Heard visited home folk town on business. at Midland Saturday and Sunday. Ollie King left Tuesday for Son-

ora, Mexico, on a prospecting trip. Miss Ora Cobb one of the efficient high school teachers was a week end working on a plat . an addition visitor to home folk at Seminole last to The Fairview Cam ery. The ad-

Mrs. H. N. Lusk returned the

here looking after his oil and agricul- Down East.' tural interests in the Toyah Valley. He will remain for a few days.

homes in Pecos.

R. L. Campbell of Kansas City, ment. ing a live wire.

the Pierce-Fordyce Oil interests in have a most pleasant visit. Pecos and vicinity.

last week to see her son, Burch, who for an article of merit which will be was seriously ill with an nfection on published in that paper on the subthe hand. He returned with her and ject of "Big Business on Small Capiis consideraby improved.

Rev. J. M. Garner of Llano has accepted the pastorate of the First family this week. They are now Manse. The Reverend Garner is said to be a very able minister.

W. S. Peck, one of the pioneers of the Toyah creek country and a prosperous alfalfa grower of that section was in town Saturday and paid The Enterprise a pleasant visit and two dollars on subscription.

Charles W. Watts, a representative of Krankaer-Zork and Maye of El Paso was a guest this week of Miss F. J. Deck the very efficient manager of the Western Union Telegraph office. Mr. Watts and Miss Deck were old school mates in Mississippi.

G. A. Barnett of Los Angeles, California, is here looking over the Pecos oil fields and will remain for several days. That he has been here heretofore and is here again is a good indication that he has faith in the

A letter received from W. A. Churchill, formerly with the .Pecos Mercantile Co., reports that at Broken Arrow, Okla., it has rained every day during last month, the fruit is all killed except a few apples and plums and the spring has been backward. He sends best wishes for the Enterprise and his Pecos friends.

H. G. Whitney, claim agent for the Texas and Pacific railway is in

Ira J. Bell left last night for Austin and Houston on business and will be gone for several days.

County Surveyor Randolph s busy dition will add pout two city blocks.

Mrs. B. w. CanDeren and son, early part of the week from a two Freddy, Mr. and Mrs. James Vanweeks visit to home folk at Oklahoma Deren and Miss Catherine Walker motored in from Toyah Valley Tues-Geo. S. Hulings of Oil City, Pa., is day evening to see the play "Way

The Pecos Hotel is now under a new management and is being re-W. L. Howard has purchased Mrs. painted inside and out and other im-Jo Camp's beautiful home and will provements are under way. Mrs. move into this property at an early Mayme Payne of Ardmore, Okla., is date. This is one of the prettiest in charge and guarantees clean beds, good meals and courteous treat-

Mo., is a Pecos visitor and interested Rev. and Mrs. C. S. McCarver will in the oil game. He is a splendid leave tonight for a visit during the gentleman and impresses one as be- summer to their daughters who are scattered all over Central and North Mrs. W. R. Rhodes and two Texas. Their first stop will be at daughters of Midland are here visit- Ranger. The many Pecos friends of ing Mr. Rhodes who has charge of these good people hope they may

Mrs. Arthur Black this week re-Mrs. J. T. Hubbs was in Carlsbad ceived a check from the Delineator tal." It must have been a very worthy article as it was chosen from a number of others on a competitive Baptist church and arrived with his contest. The many friends of Mrs. Black will watch the Delineator with comfortably located in the Baptist much anticipation of her splendid article. Mrs. Black is not the only one, however, of the residents of Pecos whose talent is appreciated by magazines as sev ral articles have recenty been accepted and paid for which were written by citizens of

PECOS ABSTRACT CO.

WARN BUILDING.

An Abstract of Title is of no value, unless you can RELY upon

Our Abstract Can Be Relied On

PECOS CITY, TEXAS

Opposite First National Bank

1921

Will your funds be protected during 1921? They will if deposited in this bank — a State Guaranty Fund bank.

The non-interest bearing and unsecured deposits of this bank are protected by the State of Texas State Bank Guarantee Fund.

THE PECOS VALLEY STATE BANK

GUARANTY FUND BANK

Member Federal Reserve Bank

Everything Served the Market Affords

BOSTON CAFF

RECOGNIZED AS THE LEADING RESTA

ONE-HALF BLOCK WEST OF PECOS VALLEY STATE BANK

JOHNSTON & CLAIR, Proprietor

THE ENTERPRISE CLASSIFIED ADS GET RESUL

Spring and Summer Clothes For Men

Suits From \$17.50 to \$35.00

Quality Value Tailoring

Meets The Rigid Demands of Formal and Informal Dress Men Who Desire Correctness and Refinement in Their Clothes, Will Find the Tailoring In Our Clothes Of More Than Usual Interest

> All Wool Suits at from \$29.75 to \$35.00 Well Tailored and Correctly Made

COOL CLOTHS AND PALM BEACHES At \$15.00 to \$17.50

SEE OUR SUITS

There Is Personal Satisfaction Awaiting You

PECOS MERCANTILE CO.

Pecos Mercantile Company

Solicits your business for anything you may need from

The Cradle To The Grave

Seventeen years we have served the public in a satisfactory manner. Due to our buying power we are always in position to take advantage of the market and give our customers the benefit of it.

Intelligent people know that quality is first consideration in merchandise and we have adopted that policy-Not How Cheap but How Good.

Our various departments are complete and at your service. If not now eventually you will be numbered among our satisfied customers—to our mutual profit.

Pecos Mercantile Company